

Purchased: 10/28/11



## **Table Of Contents**

**Regional Surf Overview** 

**Regional Map** 

**Surf Spots** 

**Blacks** 

**Scripps** 

La Jolla Shores

Horseshoe

Windansea

**Birdrock** 

**PB Point** 

Old Man's/Tourmaline

**Pacific Beach** 

**Mission Beach** 

**Ocean Beach** 

**Sunset Cliffs** 

**Coronado Beach** 

**Imperial Pier NS** 

**Imperial Pier SS** 

Tijuana Slough

**Current Forecast** 

**Travel Info** 

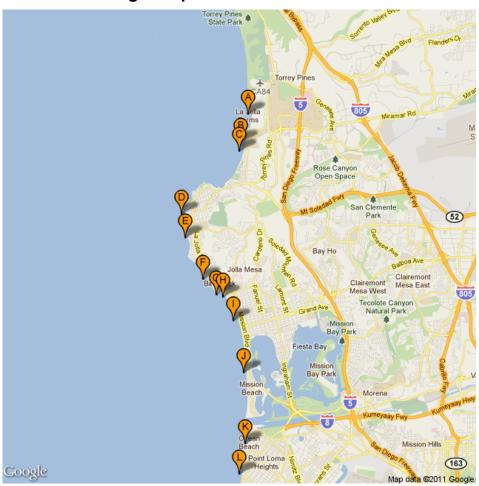
**Local Surf Shops And Schools** 

**Surfline Tips and Tricks** 

**Related Content** 

The Bill Of Lefts And Rights

## South San Diego Map



A - Blacks
B - Scripps
C - La Jolla Shores
D - Horseshoe
E - Windansea
F - Birdrock
G - PB Point
I - Pacific Beach
K - Ocean Beach
L - Sunset Cliffs
M - Coronado Beach
N - Imperial Pier NS
O - Imperial Pier SS

H - Old Man's/Tourmaline

P - Tijuana Slough

## **Blacks**





Need more detail? View this map online

## Description

This is the best beachbreak in the county, and everyone knows it. The saving grace here is the long hike due to the sheer cliffs. It requires a time commitment that rules out most before-the-job or lunch-break sessions. There are three main peaks, shifting phantom peaks and sneaky insiders that work according to conditions. A deepwater canyon attracts most any swell with west in it and holds waves from 2 feet to as big as it gets. During head-high and smaller swells, low to medium tides are best, but, during large swells, it's less tide sensitive. It should be obvious, by the glider port on the north end, that the dominant wind is onshore. Which is, as Black's northern residents will tell you, the perfect direction to tickle a heavily tanned, stark-naked bum.

Black's has long been a celebrated nudist beach, existing in spite of a 1976 city-wide vote banning nudity here and at other city beaches. In fact, the nudies may be able to claim a more entrenched, if not longer, residence at Black's than surfers. But the obscene and surfing have come, over the years, to meld into the essential Black's experience. In an attempt to reign in the freewheeling nudists, the city imposed a "nude line," which is basically a line drawn in the sand and a couple of signs posted. The line is about 20 yards north of Black's North Peak and prohibits nudity south of it. Squeamish surfers can now use the gated road off of La Jolla Farms Road, which ends up at the South Peak, and avoid the nudists altogether. From the bluff above, on a clear day, you can see Catalina Island. So, be warned: a line in the sand on this broad beach doesn't offer much protection against exposure to renegade franks and beans.

More Blacks Travel Info:

Places To Eat, Places To Stay, Things To Do

#### **Best Tide:**

low to mid

#### **Best Swell Direction:**

W, NW, SW (long period over 15 second)

#### **Best Size:**

2 to 15 feet

#### **Best Wind:**

E, SE

#### Perfect-O-Meter:

8 (1=Lake Erie; 10=Jeffreys Bay)

#### **Bottom:**

sand, offshore canyon

#### **Ability Level:**

advanced

#### **Bring Your:**

shortboard, gun, changing towel, hiking shoes

#### **Best Season:**

winter

#### Access:

requires a long hike and a longer-than-average time commitment

#### **Crowd Factor:**

often heavy

#### Local Vibe:

competitive

#### Bicep Burn:

8-10 (1=1ft Waikiki; 10=15ft Ocean Beach)

#### Poo Patrol:

2 (1=clean; 10=turds in the lineup)

#### Shark Danger:

The canyon is a breeding ground for white sharks, and leopard sharks dot the beach in the summer, but you probably wont be bothered unless you're very unfortunate. (1=none; 10=bring an iron cage)

#### Hazards:

Crumbling cliffs falling on the beach, getting caught in the impact zone of a 10-foot South Peak bomb, walking too far north past the "nude line"

# **Scripps**





Need more detail? View this map online

## Description

One of the most popular beachbreaks in southern San Diego, the sandbars that form at La Jolla Shores and either side of Scripps Pier have qualities that augment the beaches to the south. This stretch of beach isn't quite as tide-sensitive as Mission or Pacific Beach, which makes it the overflow spot for the masses. Although it can be smaller than the surrounding breaks -- Black's, in particular -- its sandbars hold more swell before closing out. And a south wind, which mottles waves in other parts of the county, can blow off or move sideshore here. While the Shores is ground zero for most of the area's beginners, Scripps is a favorite for local hotshots and often draws photographers and filmers. Also in the mix are students from UCSD and other area colleges. West and northwest swells work best, and the rights dominate at these times. Be aware that water quality is often affected by drain outfall directly at the beach. City lifeguards warn that water contact should be avoided for 72 hours after a storm event.

More Scripps Travel Info:

Places To Eat, Places To Stay, Things To Do

#### Best Tide:

mid

#### **Best Swell Direction:**

Shorter period W; NW less than 15 seconds; long period SW over 15 seconds

#### **Best Size:**

3 to 6 feet

#### **Best Wind:**

E, SE, even S

#### Perfect-O-Meter:

6 (1=Lake Erie; 10=Jeffreys Bay)

#### Bottom:

sand

## Ability Level:

beginner and up

#### **Bring Your:**

shortboard, longboard

#### **Best Season:**

winter

#### Access:

Easy -- it's where La Jolla Shores Drive meets Torrey Pines Road.

#### **Crowd Factor:**

often packed

#### Local Vibe:

competitive

## Bicep Burn:

5 (1=1ft Waikiki; 10=15ft Ocean Beach)

#### Poo Patrol:

5 (1=clean; 10=turds in the lineup)

#### Hazards:

beginners

# La Jolla Shores

No photo available for this spot



Need more detail? View this map online

## Description

La Jolla Shores

# Horseshoe

No photo available for this spot



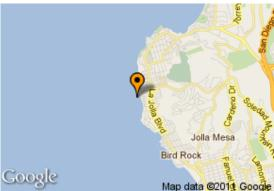
Need more detail? View this map online

## Description

Horseshoe

## Windansea





Need more detail? View this map online

## Description

Cobalt water speckled on the horizon where the kelp bed has stopped short of its urge to reach for the sky; the shape-shifting peaks emerging and reacting with elemental choreography; the inside shorepound, arid sandstone ledges, rocky shoreline and the iconic shack at Windansea -- combine these with the gaggles of European men prancing about in banana hammocks, and you'll think it's the Mediterranean with waves. The stretch of San Diego's coast from PB Point to La Jolla Cove is peppered with reefs. In the early days, these reefs contributed more to California surfing than most any other length of the coast in the state. The peak at Windansea has been the main stage of the area since the 1930s. Previous histories of the spot have divided conglomerations of surfers who have passed here into movements and revolutions: the Plant Boys, the Meal Hall gang, the Red Fin era, etc. Once the favorite spot of beer-swillin', beast-riding watermen, Windansea has become, in recent years, the center of the community. The wave that spawned Hawaii's first generation of big-wave surfers and developed a round of hotshot Californians in the '70s has since been relegated to fun-wave status. Surfers looking for more critical waves have moved on, even if only a quarter-mile south to Big Rock. But the community has filled in where the mavericks have left off, and the surf culture at Windansea continues to thrive.

More Windansea Travel Info:

Places To Eat, Places To Stay, Things To Do

#### **Best Tide**

varies medium-low to high, low for the Cove, high for Big Rock

#### **Best Swell Direction:**

NW, WNW, SW, SSW; straight W swells are blocked by San Clemente Island

#### Best Size

3-12 feet, up to 20 feet+ at the Cove

#### **Best Wind:**

Е

## Perfect-O-Meter:

5-8 (1=Lake Erie; 10=Jeffreys Bay)

#### Bottom:

rock, sand, eelgrass

#### **Ability Level:**

medium to advanced

#### **Bring Your:**

shortboard, longboard, Windansea Surf Club dues, kneeboard at Big Rock

## Best Season:

year-round

#### **Crowd Factor:**

San Diego Zoo without the zoo-keeper, mobbed

#### Local Vibe:

surly, competitive, one of the least friendly places in Southern California

#### Rican Rurn

5-8 (1=1ft Waikiki; 10=15ft Ocean Beach)

#### Poo Patrol:

3 (1=clean; 10=turds in the lineup)

#### Hazards:

Drop-ins, water fist-fights at Windansea, snaking around you at Big Rock, clean-up sets, and getting washed into the caves at The Cove.

## **Birdrock**





Need more detail? View this map online

## Description

Nestled just north of Pacific Beach Point and about half a mile south of Windansea sits the area known as Bird Rock. As with all of the other surrounding spots in the larger La Jolla area, these are reef breaks. There are two dominant breaks -- South Bird Rock and North Bird Rock -- that are surrounded by a handful of lesser quality and finicky sub reefs.

Both of these breaks get waves from a variety of swell directions. Overall, S/SW swells generally produce better quality waves. This area is notorious for having long lulls when the swell is southerly. Swells coming in out of a more W/NW direction can produce decent quality waves at North Bird while the South Bird reef will only have some short, and often soft, pop-up peaks. While both spots can break through a higher tide, if a swell is large enough, they are often best at a lower- to mid-tide. Medium- to larger-sized swells are needed for both of these breaks to show their better sides. North Bird is one of the few areas in San Diego that can hold shape and form on the largest of swells, as the bigger it gets, the further out it breaks.

South winds can and most often will affect surface conditions badly. Winds out of the north to northeast are the preferred direction. A flourishing kelp bed growing just to the outside of both breaks can also keep the areas surface textures cleaner. The water clarity can be some of the best that you may find in the entire San Diego area, which bodes well for those who like to go diving when the surf is down. A wide variety of bottom contours as well as sea life assure that each and every dive will present you with a unique experience.

As with ALL of the surrounding breaks in the area, the Bird Rock region is home to some of the best surfers in San Diego. As such, a higher level of respect is needed if you expect to ride these waves in peace.

More Birdrock Travel Info:

Places To Eat, Places To Stay, Things To Do

#### Best Tide:

varies medium-low to high

#### **Best Swell Direction:**

NW, WNW, SW, SSW; straight W swells are blocked by San Clemente Island

#### **Best Size:**

3-12 feet

#### **Best Wind:**

NE

#### Perfect-O-Meter:

5-8 (1=Lake Erie; 10=Jeffreys Bay)

#### Bottom:

reef

## Ability Level:

medium to advanced

#### **Bring Your:**

shortboard, longboard

#### **Best Season:**

year-round

#### Crowd Factor:

San Diego Zoo without the zoo-keeper, mobbed

#### Local Vibe:

surly, competitive, one of the least friendly places in Southern California

#### Bicep Burn:

5-8 (1=1ft Waikiki; 10=15ft Ocean Beach)

#### Poo Patrol:

3 (1=clean; 10=turds in the lineup)

#### Hazards:

Drop-ins

# **PB Point**

No photo available for this spot



Need more detail? View this map online

## Description

PB Point

# Old Man's/Tourmaline

No photo available for this spot



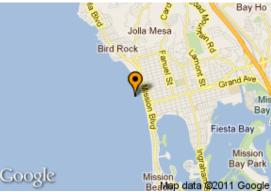
Need more detail? View this map online

## Description

Old Man's/Tourmaline

## **Pacific Beach**





Need more detail? View this map online

## Description

PB Point is a rolling right that meanders through various slow sections. In fact, it's the slowest wave around and requires a low tide and swell with push to make it decent. There was a time, though, when these qualities made the Point ideal. The very first San Diego shack, a copy of the Polynesian throwback at San Onofre, was erected at PB Point during the early '40s. This was the first headquarters of Pacific Beach and La Jolla surfers before they migrated to Windansea. The shack was rebuilt there in 1946. It seems they were moving on to better hunting grounds. Which makes one wonder: where would the shack be now if the tradition had continued?

As a social gathering place, and center of a community, the parking lot and beach at the end of Tourmaline Street is something to be cherished -- old friends, old stories, old boards, and a brand-new sunset every night. The atmosphere here is the antithesis of the aggro jostling going on just a quarter of a mile away at the Crystal Pier. The people who surf Tourmaline love it. And you'd have to be bleary-eyed with love to stick with waves that mushy. Longboards are the rule.

More Pacific Beach Travel Info:

Places To Eat, Places To Stay, Things To Do

Best Tide: medium to high

· ·

**Best Swell Direction:** 

W, NW, SW

Best Size:

3 to 6 feet

Best Wind:

Perfect-O-Meter:

1 to 7 (1=Lake Erie; 10=Jeffreys Bay)

Bottom:

sand

Ability Level:

beginner and up

**Bring Your:** 

shortboard, longboard, 12-foot

paddleboard

Best Season: winter

Access:

easv

Crowd Factor:

plenty of traffic

Local Vibe:

mellow

Bicep Burn:

3 (1=1ft Waikiki; 10=15ft Ocean Beach)

Poo Patrol:

3 (1=clean; 10=turds in the lineup)

Hazards:

Attempting to rip mush on a shortboard, getting hit by a loose 12 foot board.

## Mission Beach





Need more detail? View this map online

## Description

Roller skates, Rollerblades, roller coaster, skateboards, bicycles, tricycles, runners, joggers, low riders, walkers, talkers, streakers and gawkers -- everything in Mission Beach is on the move. Representative of that fact, city workers are now widening the ever-popular boardwalk to twice the width of the Pan-American Highway. And, while surfing at other city beaches is the only show, the lineup in Mission is a sideshow.

This stretch of sometimes-peaky beachbreak fronted by mismatched condos is the bellwether of surfing in central San Diego. There is always a little something breaking here. The beach receives action from northwest to southwest swell and is a year-round spot. Wave shape is mediocre to good, but is certain to change with tide and shifting sandbars. There are the occasional magic sessions. It's best on a medium tide with 3- to 6-foot swell. The beach is plagued by closeouts on larger days and/or low tide. Good inside/reform sandbars form in spring and summer, and these are best at high tide. A major player here is wind. There is usually a bump to the surface by 11 a.m., regularly glassing off near dusk -- Santa Ana conditions are the obvious exception. During summer months, parking and the crowd on the boardwalk can be a freak show, but most of these people will only get their feet wet. Water temps range from the mid50s in winter and early spring to the low 70s come August and September.

The South Mission Jetty holds a classic left sand wedge peaking just off the jetty channel. It breaks on a west or northwest and is ideal on a low to mid-tide. Its wall is rippable and the pocket sometimes barrels. The rock jetty wards off a south wind fairly well, and the wave can have good form when the rest of Mission is blown out. The takeoff zone is immeasurably small, meaning the crowd at the peak will sit close enough to hold hands and thumb wrestle -- obviously, a tight niche. To make matters worse, this is a favorite filming spot for local talent. When the main peak of the jetty is working, there is usually a peak that swings wide, just north of the pack. Sitting here or farming insiders are good alternatives to the grudge match going on at the peak. It is easy as can be to check the wave from the public parking lot at the end of Mission Boulevard.

If the waves suck, there is usually a game of ball going on at the basketball courts next to the parking lot.

More Mission Beach Travel Info: Places To Eat, Places To Stay, Things To Do

#### **Best Tide:**

mid

#### **Best Swell Direction:**

W, NW, SW

#### **Best Size:**

3 to 6 feet; up to 10 feet at the Jetty

## Best Wind:

E; S at the Jetty

#### Perfect-O-Meter:

1 to 5 (1=Lake Erie; 10=Jeffreys Bay)

#### Bottom:

sand

#### **Ability Level:**

beginner to advanced

#### **Bring Your:**

shortboard, longboard, roller blades

#### **Best Season:**

fall, winter, and spring

#### Access:

Easy, but parking and traffic can be a lesson in road rage during summer months.

#### **Crowd Factor:**

light at the beachbreak, zooed at the Jetty

#### Local Vibe:

Usually amiable, though the jetty is a different story.

#### Bicep Burn:

3 (1=1ft Waikiki; 10=15ft Ocean Beach)

#### Poo Patrol:

3 (1=clean; 10=turds in the lineup)

#### Hazards:

getting run over by a roller bladder on the boardwalk, locals at the South Mission Jetty, car rip-offs

## Ocean Beach





Need more detail? View this map online

## Description

Not to be confused with its northern franchise, this small stretch of sand's most elemental physical trait is its location at the end of the Interstate 8. This is where anyone aimlessly heading west will end up, so the beach gets all kinds. It also receives all kinds of swell, and often offers ridable waves when the rest of central San Diego is dry. The town itself is a bastion of liberalism, while the rest of San Diego is, well, also dry. It's the hippiest, if not hippest, San Diego beach community.

On the north end, Big Jetty is a hollow right breaking off of the southern jetty of the Mission Bay entrance. It begins with a steep peak and a small takeoff zone, but then elongates into a long, fast right wall. It sections depending on the sandbar and swell direction. Both sets and insiders are similarly shaped, and the break, although preferring a mid- to low tide, will break well on just about any tide. Closeouts are the rule with swell pushing 8 feet plus. The thing to consider here is the San Diego River. Closures are frequent due to runoff from storm events and sewage spills, and signage warning of pollution has been permanently established here. Many local surfers have gotten sick after surfing the jetty. Worse still is the fact that the jetty breaks directly in front of Dog Beach, the only area beach where dogs are allowed to run free, which means there are more land mines in the sand here than in all of Cambodia.

Avalanche is a predominately left peak that breaks just north of the finger, or little, jetty bisecting Ocean Beach. It's consistent, and breaks on a variety of tides and just about any swell with a little west in it. Various peaks form just north of the main peak, holding both rights and lefts. This section of the beach is blackballed during summer months from 11 a.m. to 5 p.m. During after-work sessions in summer, it's possible to see more neoprene out there than water -- i.e., it's crowded.

The Ocean Beach Pier at the end of Newport Street is the most accessible spot in an area of accessible spots. Both right and left peaks, it's temperamental, shifty, unpredictable, perennially surfed and most often mediocre. This is not to say that it doesn't have its good days. When it is working well, usually it's the right peeling into the pier that is the main attraction. There's a mushy, rock-and-sand left on the south side of the pier that often shoots surfers through the pier's pylons at a snail's pace. Local lore says that this left was a solid reef/sand break before the construction of the pier in 1962, but nowadays one can only stand on the pier and imagine its former glory. Like other local spots, the breaks around the pier are happiest on a low to mid-tide, a swell with a little west in the mix and light wind.

#### **Best Tide:**

mid

## **Best Swell Direction:**

W, NW, SW

#### **Best Size:**

3 to 6 feet

#### **Best Wind:**

Ε

#### Perfect-O-Meter:

1 to 6 (1=Lake Erie; 10=Jeffreys Bay)

#### Bottom:

sand

#### **Ability Level:**

beginner to advanced

#### **Bring Your:**

shortboard, longboard, hybrid

#### **Best Season:**

fall, winter, spring, or a big SW in summer

#### Access:

Easy -- enter the parking lot at the end of Voltaire Street, or park by the pier at the end of Newport Street.

#### **Crowd Factor:**

packed in summer

#### **Local Vibe:**

stuffy

#### Bicep Burn:

3 (1=1ft Waikiki; 10=15ft Ocean Beach)

#### Poo Patrol:

5; 10 if the San Diego River is flowing (1=clean; 10=turds in the lineup)

#### Hazards:

getting sick from the runoff

More Ocean Beach Travel Info: Places To Eat, Places To Stay, Things To Do

## **Sunset Cliffs**





Need more detail? View this map online

## Description

At the crusty edge of a city of 1.2 million, the bucolic atmosphere of these reefbreaks is impressive. Beginning in a small neighborhood, the cliffs extend into the chaparral-carpeted U.S. Naval Reservation of Point Loma. A thick kelp bed several hundred yards outside the breaks smoothes the bump out of westerly wind, making it an ideal place to surf when the beaches are blown out. To access most of these breaks, rocky cliffs -- and, often, exposed reef -- must be navigated. Long paddles mired by sea grass and kelp are the norm. The Cliffs produce waves during fall, winter and spring on west and northwest swells, with a couple of southwesterly exceptions. There are many head-high and overhead days, but most of these spots max out before reaching 8 feet. The speed of these waves is often dictated by tide. Low to mid-tide is best. Depending on the power of a swell, mid- to high tide can be slower to nonexistent. Super-low tides dramatically alter the character of the breaks, sometimes making things interesting with shifting peaks and new sections. There are a couple of short, high-tide spots, but these are the exception. Most of the Cliffs' breaks experience long periods of doldrums in the summer.

Like an island chain, the breaks here are linked in spirit, yet remain individually defined. Illustrative of the fact, San Diego legend Skip Frye has been known to paddle south, surfing one break to another, and, with the grace of an albatross, turn around and surf and paddle back north. This isn't to say the paddles aren't long. There are huge channels, and, to cover all of the breaks, you'd have to paddle and surf more than three miles.

The area holds a minority of performance waves with many lesser alternatives. The ability required to surf these waves often varies with conditions. When the swell is big, there are always a lot of people about and occasional emergency lifeguard runs. Strong currents are predictable at these times. Surfers inexperienced with the area are often unable to get back up the cliff trails during bigger days with higher tides. Some have been battered against the cliffs while trying to exit the water. Also, no matter how big the waves, the cliffs themselves present formidable danger. Almost everything that walks or rolls has taken the short route to the bottom.

As with any good California reefbreaks that are buffered by steep cliffs, nice homes and relative isolation, Point Loma is tight-knit community. Many of the surfers here are third-generation locals and almost all of them have augmented their working lives to accommodate their time in the water. King-of-the-hill style localism is in practice. Common sense goes a long way. Paddle out one at a time and, to score points in the eyes of the salty dogs, don't wear a leash.

#### **Best Tide:**

medium to low

#### **Best Swell Direction:**

W, NW

#### Best Size:

3 to 10 feet

#### **Best Wind:**

Ε

#### Perfect-O-Meter:

3-7 (1=Lake Erie; 10=Jeffreys Bay)

#### Bottom:

limestone reef and rock heads with sharp mollusks

#### **Ability Level:**

experienced

#### Bring Your:

shortboard, longboard, Point Loma Nazarene University parking pass

#### Best Season:

fall, winter, spring

#### Access:

Difficult -- many spots require navigating cliff trails, long walks, and the breaks at the point require boat access.

## Crowd Factor:

moderate to heavy

#### Local Vibe:

stuffy to downright mean

#### Bicep Burn:

6-8; it's a long way out there (1=1ft Waikiki; 10=15ft Ocean Beach)

#### Poo Patrol:

3 (1=clean; 10=turds in the lineup)

#### Hazards:

entering and exiting the Cliffs during high tide and a big swell, local hospitality

More Sunset Cliffs Travel Info: Places To Eat, Places To Stay, Things To Do

# **Coronado Beach**





Need more detail? View this map online

## Description

Coronado Beach

# **Imperial Pier NS**





Need more detail? View this map online

#### Description

This is the end of the country -- head west or south any distance, and you'll either be wet or in Mexico. Despite the socioeconomic factors at work here -- a first- and a third-world nation divided by the most heavily trafficked border on the globe -- a surf off the borderland of Imperial Beach can be a serene experience. From the Interstate 5, take Palm Avenue to the beach, then head south on Seacoast Drive. Pull off on any number of side streets and find your own peak. IB, as it's known, breaks year-round and holds some of the best sandbars in San Diego County. Southwest swells are received better here than most any spot in central San Diego, making it a good summertime alternative to Mexico's beaches. Medium tides work best. The shape and location of sandbars vary: sometimes it's hotter near the pier, and sometimes it's better farther south. The very end of Seacoast Drive is a popular spot. There's plenty of public parking, and, south of that, sand and ocean to one side, and wetlands to the other.

More Imperial Pier NS Travel Info:

Places To Eat, Places To Stay, Things To Do

#### **Best Tide:**

mid

#### **Best Swell Direction:**

W, NW, SW, S

#### **Best Size:**

3 to 6 feet

#### **Best Wind:**

E, NW at Coronado

#### Perfect-O-Meter:

6 (1=Lake Erie; 10=Jeffreys Bay)

#### Bottom:

sand

## Ability Level:

beginner to advanced

#### **Bring Your:**

shortboard

## Best Season:

Year-round

#### Access:

easy

#### **Crowd Factor:**

light

#### Local Vibe:

Protective. Again, you're not welcome here, and they'll wax your windows to prove it. One of the last localized spots in San Diego.

## Bicep Burn:

3 (1=1ft Waikiki; 10=15ft Ocean Beach)

#### Poo Patrol:

10, thanks to the Tijuana River (1=clean; 10=turds in the lineup)

#### Shark Danger:

Out to sea, for sure. (1=none; 10=bring an iron cage)

#### Hazards:

Big poops in the lineup and who knows what else for the Tijuana River, big sharks outside of Tijuana sloughs

# **Imperial Pier SS**





Need more detail? View this map online

#### Description

This is the end of the country -- head west or south any distance, and you'll either be wet or in Mexico. Despite the socioeconomic factors at work here -- a first- and a third-world nation divided by the most heavily trafficked border on the globe -- a surf off the borderland of Imperial Beach can be a serene experience. From the Interstate 5, take Palm Avenue to the beach, then head south on Seacoast Drive. Pull off on any number of side streets and find your own peak. IB, as it's known, breaks year-round and holds some of the best sandbars in San Diego County. Southwest swells are received better here than most any spot in central San Diego, making it a good summertime alternative to Mexico's beaches. Medium tides work best. The shape and location of sandbars vary: sometimes it's hotter near the pier, and sometimes it's better farther south. The very end of Seacoast Drive is a popular spot. There's plenty of public parking, and, south of that, sand and ocean to one side, and wetlands to the other.

More Imperial Pier SS Travel Info:

Places To Eat, Places To Stay, Things To Do

#### **Best Tide:**

mid

#### **Best Swell Direction:**

W, NW, SW, S

#### **Best Size:**

3 to 6 feet

#### **Best Wind:**

E, NW at Coronado

#### Perfect-O-Meter:

6 (1=Lake Erie; 10=Jeffreys Bay)

# Bottom: sand

## Ability Level:

beginner to advanced

#### Bring Your:

shortboard

#### **Best Season:**

Year-round

#### Access:

easy

#### **Crowd Factor:**

light

#### Local Vibe:

protective if need be

#### Bicep Burn:

3 (1=1ft Waikiki; 10=15ft Ocean Beach)

#### Poo Patrol:

10, thanks to the Tijuana River (1=clean; 10=turds in the lineup)

#### Hazards:

Big poops in the lineup and who knows what else for the Tijuana River, big sharks outside of Tijuana sloughs

# Tijuana Slough

No photo available for this spot



Need more detail? View this map online

## Description

Tijuana Slough

# **South San Diego Forecast**

\* This forecast was created on 10/28/11.

Hey, this is Chris with your South San Diego Forecast effective Thursday afternoon .

#### **FORECAST RECAP:**

Primary S-SSW Southern Hemisphere swell mix and a small,easing NW wind/groundswell was good for waist-shoulder-head high zone waves at the better exposures of SD and OC today, while top breaks in OC saw plus sets on the right tides. The well exposed spots in other areas were mainly in the knee-chest high range.

#### **FORECAST OUTLOOK:**

FRIDAY - Primary south swell slowly fades through the day with trace NW swell leftovers. Look for the best surf at the south exposed breaks where the south swell offers 2-3' waves. Breaks without the good southerly exposure stay under waist high. Deep, near 7' high tide swamps out many spots much of the morning, then look for a drained out -1' low tide in the late afternoon.

WEATHER/WIND - Light/variable winds in the morning, then WNW flow at 8-11kts for the afternoon.

Best Bet: Early morning or early afternoon session between tides at south exposed breaks before the wind comes up too much.

Worst Bet: Although clean, most spots will be swamped out much of the morning on the deep 7' high tide. Expect walled up conditions at the beachbreaks on the late afternoon negative low tide.

Fading old south swell, trace NW swell going into the weekend. Expect BIG TIDAL SWINGS. Check the full premium forecast below for more details and the long range outlook!

Surfline's RATING OF SURF HEIGHTS AND QUALITY

FRIDAY 10/28 FAIR	SATURDAY 10/29 POOR TO FAIR	SUNDAY 10/30 POOR	MONDAY 10/31 POOR TO FAIR	TUESDAY 11/01 POOR TO FAIR
SURF: 2-3 ft thigh to waist high	SURF: 1-2 ft knee to thigh high occ. 3 ft	SURF: 1-2 ft knee to thigh high occ. 3 ft	SURF: 1-3 ft ankle to waist high	SURF: 2-3 ft knee to waist high
Primary South swell starts to ease; Minimal NW swell; strongest for good south spots; clean in AM, but with BIG HIGH TIDE; Drained PM low tide	Mainly small/easing South swell; minimal SW and NW swells mixing in; BIG TIDAL SWINGS	Minimal SW-South and NW swells; poor due to lack of swell; BIG TIDAL SWINGS	Small NW wind/groundswell mix; small SW swell	Possible new NW groundswell moving in, stay tuned, small NW windswell, small SW swell

#### WINDS:

Γ	02.AM	08.AM	02PM	08PN		02.AM	08.AM	02PM	08PM	02.AM	08.AM	02 PM	08PM	02.AM	08.AM	02PM	08PM	02.AM	08.AM	02 PM	08PM
ı	4 kts	3 kts	10 kts	8 kts		5 kts	3 kts	10 kts	6 kts	2 kts	3 kts	8 kts	5 kts	2 kts	2 kts	8 kts	1 kts	0 kts	1 kts	8 kts	4 kts
ı	319°	353°	289°	321°	:	329°	323°	279°	311°	344°	345°	281°	313°	320°	329°	262°	292°	131°	308°	270°	325°
ı	NW	N	WNW	NW		NW	NW	w	NW	NNW	NNW	WNW	NW	NW	NW	w	WNW	SE	WNW	w	NW
ı	4 4	<b>*</b> 2	<b>5 5</b>	ই ই	4	<b>* *</b> :	4 4 9	▶ 🕰	<b>24</b>	+ *	4 1		11 4	4 4	* * 4	<b>&gt; +&gt;</b> 1		# # :	<b>*</b> + 4	> 4> 4	<b>u</b>
ı	05.AM	11A	и 05PN	vi 11	РМ	05.AM	11.AM	05 PM	11P	vi 05.AN	1 11AN	4 05PN	/ 11Ph	∮1 05AN	4 11AM	05 PM	11PM	05AM	11AM	05PM	11P
ı	4 kts	4 kts	11 kt	ts 6 k	ts	4 kts	3 kts	8 kts	3 kt	2 kts	3 kts	8 kts	3 kts	2 kts	3 kts	5 kts	0 kts	1 kts	3 kts	6 kts	4 kt
ı	332°	316°	296°	327	•	299°	303°	299°	342	332°	293°	285°	340°		267°	272°	229°	320°	267°	283°	3185
1	NNW	NW	WNW	/ NV	V	WNW	WNW	WNW	NNW	WWW.	WNW	WNW	' NNW	d NW	w	w	SW	NW	w	WNW	NW

#### TIDES:

1.49	10:17 <i>A</i> M:6	).85ft 11:47PN	11:01.4M:6 4:4.15ft	.54ft 12:50 <i>A</i>	M:3.82ft 11:49.Av	1:6:03ft 2:05	;AM;3.63ft 12:46PM;5.	42ft 3	32.AM;3.67ft 1:57PM;4.6	3ft
4:08	AM:1.33ft	5:29PM:-1.27ft	4:50AM:1.72ft	6:23PM:-0.96ft	5:37AM:2.14ft	7:23PM:-0.53ft	6:37.4M.2.53ft	8:30PM:-0.12	8:04AM:2.8ft ft	9:42PM:0.:
Lo	w: 4:08AM	: 1.33 feet	Low: 4:50AM: 1	1.72 feet	High: 12:50AM	: 3.82 feet	High: 2:05AM : 3.63	3 feet	High: 3:32AM : 3.67 f	eet
Hi	gh: 10:17AN	l: 6.85 feet	High: 11:01AM :	6.54 feet	Low: 5:37AM:	2.14 feet	Low: 6:37AM : 2.53	3 feet	Low: 8:04AM : 2.80 f	eet
Lo	ow: 5:29PM :	-1.27 feet	Low: 6:23PM : -	0.96 feet	High: 11:49AM	: 6.03 feet	High: 12:46PM : 5.4	12 feet	High: 1:57PM : 4.80 f	eet
Hi	gh: 11:47PM	: 4.15 feet			Low: 7:23PM:	-0.53 feet	Low: 8:30PM : -0.1	2 feet	Low: 9:42PM : 0.21 f	eet

#### WEATHER:



MOSTLY SUNNY 65 - 71°F



CLOUDY 66 - 72°F



PARTLY CLOUDY 67 - 74°F



MOSTLY SUNNY 64 - 72°F



SUNNY 64 - 70°F

#### LONG RANGE FORECAST OUTLOOK

**WIND/WEATHER SYNOPSIS:** Weak high pressure sets up over the region Friday through the weekend, with generally light and variable morning wind before light to moderate onshore W/WNW wind builds in the afternoons 7-11kts. Winds are due to stay on the light side through early next week.

**SPECIAL TIDE NOTE:** Big tidal swings through the rest of this week! Expect deep 6'+ to 7' high tides in the mid/late mornings, which will swamp out or even shut down many spots. Then a negative low tide will show in the late afternoon/early evenings for drained out conditions at many spots. Plan your sessions accordingly to the specific break's tide favor.

**NORTH PACIFIC SWELL/SURF ACTIVITY:** The current NW swell (295-300+ deg) mix fades to just small leftovers on Friday. We will see some new, extreme angled NW swell (300++) over the weekend and into early next week, but the vast majority of that swell will pass by. Top spots may see some waist high surf, but most breaks will stay below that.

Going further out, charts indicate that yet another high latitude NPAC storm will track through the Alaskan Gulf over the next few days, which could send a better bump of NW swell (295-300+ deg) to Southern CA around Nov 1st-2nd. Much of this swell will again bypass Southern California, but best breaks could see some fun sets. Stay tuned for updates as this storm/swell system develops.

TROPICS: All quiet at the moment.

**SOUTH PACIFIC SWELL/SURF ACTIVITY:** S groundswell mix 180-190 deg) will be easing on Friday, with the most size showing early. Look for 3-4' surf at the better exposures of North OC through select summer spots of South OC and SD, with a smaller share showing in Southern Ventura through North LA. Standout breaks (mainly of North OC) will produce occasional sets up to head high during the best tides. The trend towards smaller, fading surf continues through the weekend, for minor leftovers by Sunday.

Going further out, we'll see a long run of small SW to SSW swell (215-190) for the Halloween and the first few days of November, thanks to mostly zonal flow in the southwest Pacific lately. All of these swells look small, but will offer some rideable waves in the best area of Orange County (waist high and a little better at those good spots, smaller elsewhere).

Beyond that, it looks like we could get something a little better for the 5th-7th out of the SW/SSW (195-210) and then a stronger Southern Hemi around the 10th-12th. Stay tuned, we'll have more details on these potential swells in the next few days.

#### 7-DAY LOLA OFFSHORE SWELL & REGIONAL SURF HEIGHTS

FRI 10/28	SAT 10/29	SUN 10/30	MON 10/31	TUE 11/01	WED 11/02	Surf:
Surf:	Surf:	Surf:	Surf:	Surf:	Surf:	ou
1-2ft	1-2ft	1-2ft	2-3ft	3-4ft	4-5ft	
Swell:	Swell:	Swell:	Swell:	Swell:	Swell:	
1.1ft at 16s	1.5ft at 8s	1.7ft at 8s	2.6ft at 8s	2.6ft at 15s	3.4ft at 15s	
from SW/217°	from WNW/283°	from WNW/281°	from WNW/281°	from WNW/293°	from WNW/288°	
1.1ft at 12s	1ft at 15s	1.2ft at 15s	1ft at 14s	2.2ft at 10s	1ft at 5s	
from S/190°	from SW/222°	from SW/217°	from SW/218°	from WNW/282°	from WSW/250°	
0.9ft at 14s	1ft at 12s	0.9ft at 10s	0.6ft at 11s	1.1ft at 4s	0.9ft at 14s	
from S/190°	from SW/222°	from SW/217°	from SW/218°	from WNW/282°	from WSW/250°	

#### OFFSHORE SWELL FORECAST LOCATION



The location for Surfline's LOLA 7-Day Swell Model for this region is displayed on this map. LOLA will analyze all of the various wave and swell energy merging at this offshore location and will then identify each separate swell with its specific direction, height, and swell period. Only then can we accurately forecast the surf. LOLA will then calculate the surf heights from each swell, and will display the surf height of the single dominant swell at the top. This surf height will be a good representation of the typical surf heights throughout this region over the next 7 days. There will always be surf spots with smaller surf due to less exposure to the dominant swell, and other surf spots with larger surf due to greater exposure to the dominant swell. Local underwater bathymetry may also play a strong role in affecting surf heights throughout the region. Most important is to know what swells and potential surf is running so surfers can use their local knowledge and to explore to find the best surf in a region.

# South San Diego Travel Info

#### **Blacks**

#### Places To Eat:

El Pescador, at 627 Pearl St., fixes the finest grilled-fish sandwich anywhere (858-456-2526), and it's located next to one of San Diego's best surf shops, Mitch's. If you just want a burrito, Bahia Don Bravo (858-454-8940), at 5504 La Jolla Blvd., is a notch or two above your corner taco stand. La Jolla, especially Prospect Street, is home to many fine, but pricey, dinning establishments. One of the more reasonable joints is Girard Gourmet (858-454-3321), a deli with the best turkey, avocado and cheese sandwich in the business.

#### Places To Stay:

Just knock on any one of the mansions fronting the ocean here and ask to use their facilities -- they are unusually accommodating. Ha. La Jolla is, hands down, the most chi-chi neighborhood in San Diego, and the exuberance of its elite resorts borders on bizarre. The Chopra Center for Well Being, for example, offers the Pizichilli treatment (\$210), a stream of heated oil poured over the body while two therapists rub you down. Assuming most surfers would rather get lubed up in the ocean, a good bet is to stay in Mission, or Pacific Beach, where there are more hotels and no-tells than you can shake your stick at. Or, with rooms between \$40 and \$120, check out the La Jolla TraveLodge at 1141 Silverado St. (858-454-0791).

#### Things To Do:

Instead of hiking down the cliff, jump off of it. Hang gliding and paragliding instruction can be found above Black's at the International Gliderport, 2800 Torrey Pines Scenic Dr. (858-452-9858; www.flytorrey.com). Or, walk south to La Jolla Shores and pick up on vacationing Arizona girls (hint: they don't like to be called Zonies). Catch a lecture at UCSD, or go listen to the sound of DNA being decoded at the gang of bio-tech labs nearby. Find out what Scripps Institute of Oceanography is really up to at Birch Aquarium, 2300 Expedition Way (858534-3474). If you haven't got enough hiking and beautiful views by now, Torrey Pines State Beach and Reserve is just up the coast on the Pacific Coast Highway (858-755-2063). Handicappers can try to win enough money to actually live in La Jolla at the Del Mar Thoroughbred Club, open July through September, at 2260 Jimmy Durante Blvd. (858-755-1161); general admission is \$3. Also, see the La Jolla Reefs "Other Things to Do" entry.

## **Scripps**

#### Places To Eat:

El Pescador, at 627 Pearl St., fixes the finest grilled-fish sandwich anywhere (858-456-2526), and it's located next to one of San Diego's best surf shops, Mitch's. If you just want a burrito, Bahia Don Bravo (858-454-8940), at 5504 La Jolla Blvd., is a notch or two above your corner taco stand. La Jolla, especially Prospect Street, is home to many fine, but pricey, dinning establishments. One of the more reasonable joints is Girard Gourmet (858-454-3321), a deli with the best turkey, avocado and cheese sandwich in the business.

#### Places To Stay:

Just knock on any one of the mansions fronting the ocean here and ask to use their facilities -- they are unusually accommodating. Ha. La Jolla is, hands down, the most chi-chi neighborhood in San Diego, and the exuberance of its elite resorts borders on bizarre. The Chopra Center for Well Being, for example, offers the Pizichilli treatment (\$210), a stream of heated oil poured over the body while two therapists rub you down. Assuming most surfers would rather get lubed up in the ocean, a good bet is to stay in Mission, or Pacific Beach, where there are more hotels and no-tells than you can shake your stick at. Or, with rooms between \$40 and \$120, check out the La Jolla TraveLodge at 1141 Silverado St. (858-454-0791).

## Things To Do:

La Jolla Cove is a great place to snorkel, due to its location at the edge of an underwater wildlife reserve. Just up Jenner Street from the Cove, check out the Crescent Cafe, where you can access one of the Seven Sisters caves through a stairway in the former Shell Store. Although it's not so legal, many people jump off the cliffs between the Cove and the Seven Sisters caves at high tide. South of the Cove on Jenner Street is the Children's Pool, a manmade beach and breakwater, which is a terrible place to take a kid, but a great one for watching the sea lions that have taken it over. One of the Jewel's real gems is the Museum of Contemporary Art, 700 Prospect St., which is housed in a local landmark that overlooks a couple of reefs not named here -- \$2 to \$4 (858-454-3541). North of the La Jolla Shores and above the Scripps Pier is the stately Birch Aquarium, 2300 Expedition Way (858534-3474). Catch a breath of fresh air at Torrey Pines State Beach and Reserve -- hiking trails, pristine beach and view -- off of I-5 at Carmel Valley Road (858-755-2063)

#### Horseshoe

#### Windansea

#### Places To Eat:

El Pescador, at 627 Pearl St., fixes the finest grilled-fish sandwich anywhere (858-456-2526), and it's located next to one of San Diego's best surf shops, Mitch's. If you just want a burrito, Bahia Don Bravo (858-454-8940), at 5504 La Jolla Blvd., is a notch or two above your corner taco stand. La Jolla, especially Prospect Street, is home to many fine, but pricey, dinning establishments. One of the more reasonable joints is Girard Gourmet (858-454-3321), a deli with the best turkey, avocado and cheese sandwich in the business.

#### Places To Stay:

Just knock on any one of the mansions fronting the ocean here and ask to use their facilities -- they are unusually accommodating. Ha. La Jolla is, hands down, the most chi-chi neighborhood in San Diego, and the exuberance of its elite resorts borders on bizarre. The Chopra Center for Well Being, for example, offers the Pizichilli treatment (\$210), a stream of heated oil poured over the body while two therapists rub you down. Assuming most surfers would rather get lubed up in the ocean, a good bet is to stay in Mission, or Pacific Beach, where there are more hotels and no-tells than you can shake your stick at. Or, with rooms between \$40 and \$120, check out the La Jolla TraveLodge at 1141 Silverado St. (858-454-0791).

#### Things To Do:

La Jolla Cove is a great place to snorkel, due to its location at the edge of an underwater wildlife reserve. Just up Jenner Street from the Cove, check out the Crescent Cafe, where you can access one of the Seven Sisters caves through a stairway in the former Shell Store. Although it's not so legal, many people jump off the cliffs between the Cove and the Seven Sisters caves at high tide. South of the Cove on Jenner Street is the Children's Pool, a manmade beach and breakwater, which is a terrible place to take a kid, but a great one for watching the sea lions that have taken it over. One of the Jewel's real gems is the Museum of Contemporary Art, 700 Prospect St., which is housed in a local landmark that overlooks a couple of reefs not named here -- \$2 to \$4 (858-454-3541). North of the La Jolla Shores and above the Scripps Pier is the stately Birch Aquarium, 2300 Expedition Way (858534-3474). Catch a breath of fresh air at Torrey Pines State Beach and Reserve -- hiking trails, pristine beach and view -- off of I-5 at Carmel Valley Road (858-755-2063).

#### **Birdrock**

#### Places To Eat:

El Pescador, at 627 Pearl St., fixes the finest grilled-fish sandwich anywhere (858-456-2526), and it's located next to one of San Diego's best surf shops, Mitch's. If you just want a burrito, Bahia Don Bravo (858-454-8940), at 5504 La Jolla Blvd., is a notch or two above your corner taco stand. La Jolla, especially Prospect Street, is home to many fine, but pricey, dinning establishments. One of the more reasonable joints is Girard Gourmet (858-454-3321), a deli with the best turkey, avocado and cheese sandwich in the business. Goldfish Point Cafe serves up great breakfast and lunch.

#### Places To Stay:

Just knock on any one of the mansions fronting the ocean here and ask to use their facilities -- they are unusually accommodating. Ha. La Jolla is, hands down, the most chi-chi neighborhood in San Diego, and the exuberance of its elite resorts borders on bizarre. The Chopra Center for Well Being, for example, offers the Pizichilli treatment (\$210), a stream of heated oil poured over the body while two therapists rub you down. Assuming most surfers would rather get lubed up in the ocean, a good bet is to stay in Mission, or Pacific Beach, where there are more hotels and no-tells than you can shake your stick at. Or, with rooms between \$40 and \$120, check out the La Jolla TraveLodge at 1141 Silverado St. (858-454-0791).

#### Things To Do:

La Jolla Cove is a great place to snorkel, due to its location at the edge of an underwater wildlife reserve. Just up Jenner Street from the Cove, check out the Crescent Cafe, where you can access one of the Seven Sisters caves through a stairway in the former Shell Store. Although it's not so legal, many people jump off the cliffs between the Cove and the Seven Sisters caves at high tide. South of the Cove on Jenner Street is the Children's Pool, a manmade beach and breakwater, which is a terrible place to take a kid, but a great one for watching the sea lions that have taken it over. One of the Jewel's real gems is the Museum of Contemporary Art, 700 Prospect St., which is housed in a local landmark that overlooks a couple of reefs not named here -- \$2 to \$4 (858-454-3541). North of the La Jolla Shores and above the Scripps Pier is the stately Birch Aquarium, 2300 Expedition Way (858534-3474). Catch a breath of fresh air at Torrey Pines State Beach and Reserve -- hiking trails, pristine beach and view -- off of I-5 at Carmel Valley Road (858-755-2063).

PB Point	
Old Man's/Tourmaline	

#### **Pacific Beach**

#### Places To Eat:

Kono's Cafe, at 704 Garnet Ave., has a solid breakfast menu (858-483-1669). The finest Hawaiian plate lunch in town is served at Da Kine's (858-274-8494), 4120 Mission Blvd., on the top floor of the Promenade. From the outdoor patio at Da Kine's, you can watch the surf at the end of Pacific Beach Drive, just a block away. Be adventurous: Mission Boulevard and Garnet Avenue offer a plethora of face-feeding possibilities.

#### Places To Stay:

From 10 of the rooms at the Crystal Pier Hotel, you could wake in the morning, grab your board, hop the pier railing, and land in the lineup. Of course, you could get a ticket for jumping off of a pier, but it's physically possible. Check your tide book -- you wouldn't want to break your legs by landing on hard-packed sand. Rooms at the Crystal Pier Hotel run from \$95 to \$305, and reservations as long as six months in advance may be necessary (858-483-6983). The Banana Bungalow Hostel, at 707 Reed St., offers dorm-style rooms from \$15 a night, but it's necessary to show a foreign passport or proof of international travel (800-546-7837). Rooms at the stylish Catamaran Resort Hotel, at 3999 Mission Blvd., run from \$130 to \$315 (858-488-1081). There are smaller, less expensive hotels all along Mission Boulevard.

#### Things To Do:

Toss horseshoes, throw back beers, compare "tats," sit on the seawall and whistle at girls. Oh, wait, that's for locals. For visitors, there are a number of cheap, fun activities going on within the two-mile stretch from Mission to Pacific Beach. Of them, riding a bicycle to Windansea and back is a supreme pleasure. Bike and bodyboard rental huts are just slightly outnumbered by taco shops: if you spit, it will land on one or the other. Ride the 70-year-old roller coaster at Belmont Park for \$3.50 a pop. If the waves are flat, there is a barreling curiosity at Belmont Park's Wave House, a facility holding SD's first permanent Flow Rider. After you've mastered the artificial wave, go down to Garnet Avenue (comparable to Melrose in L.A.), get tattooed, pierced and coiffed, and you'll fit in great. Also, while cruising the boardwalk, keep your eye out for the notorious Flash (aka the Naked Man, the PB Flasher) of Mission Beach. He's tall, virtually nude and highly mobile. Insider's tip: local exotic dancers often spend their mornings tanning between Thomas and Reed streets. Bring mirrored sunglasses.

#### **Mission Beach**

#### Places To Eat:

The Guava Beach Bar & Grill, across the street from Liquid Foundation Surf Shop, cater to many of the local surfers, are open for lunch & dinner, offer a full bar, have food & drink specials daily, offer a cantina style-laid back & fun atmosphere, and play surf videos on our 10 foot projection screen nightly. And if you're looking to get pampered and spend more than \$20 on breakfast for two, walk across the street to The Mission Cafe, 3795 Mission Blvd. (858-488-9060).

#### Places To Stay:

Banana Bungalow Hostel, at 707 Reed St., offers dorm-style rooms at \$15 a night, but it's necessary to show a foreign passport or proof of international travel (800-546-7837). Rooms at the Hyatt Islandia in Mission Bay range between \$95 and \$235 or higher (619- 224-1234). There are oodles of smaller hotels all along Mission Boulevard. An army of hotel chains can be found a couple of miles inland (east on the Interstate 8) at the appropriately named Hotel Circle.

#### Things To Do:

Toss horseshoes, throw back beers, compare "tats," sit on the seawall and whistle at girls. Oh, wait, that's for locals. For visitors, there are a number of cheap, fun activities going on within the two-mile stretch from Mission to Pacific Beach. Of them, riding a bicycle to Windansea and back is a supreme pleasure. Bike and bodyboard rental huts are just slightly outnumbered by taco shops: if you spit, it will land on one or the other. Ride the 70-year-old roller coaster at Belmont Park for \$3.50 a pop. If the waves are flat, there is a barreling curiosity at Belmont Park's brand spankin' new Wave House, a facility holding SD's first permanent Flow Rider. After you've mastered the artificial wave, go down to Garnet Avenue (comparable to Melrose in L.A.), get tattooed, pierced and coiffed, and you'll fit in great. Also, while cruising the boardwalk, keep your eye out for the notorious Flash (aka the Naked Man, the PB Flasher) of Mission Beach. He's tall, virtually nude and highly mobile. Insider's tip: local exotic dancers often spend their mornings tanning between Thomas and Reed streets. Bring mirrored sunglasses.

#### **Ocean Beach**

#### Places To Eat:

With the atmosphere of a truck stop, the Old Townhouse Restaurant (619-222-1880), at 4941 Newport Ave., is a local breakfast favorite. For a very vegan lunch, check out The Juice Bar (619-226-1278) at 5001 A Newport. Pick up a wheatgrass shooter, a \$1.50 tempeh taco and wish them a Jerry Christmas and a happy Bob Weir. Meat eaters can choke down a good sub just down the block at Poma's, 846 Bacon St. (619-223-3027). Over the hill in Shelter Island, Point Loma Seafoods offers a view of the marina and the SD skyline, and serves up a mean \$5.50 squid sandwich (2805 Emerson St.; 619-223-1109)

#### Places To Stay:

There is a backpacker's hostel at 4961 Newport Ave. offering dorm-style rooms from \$15 to \$19 -- proof of international travel is required (800-339-7263). In Point Loma, at 3790 Udall St., Hostelling International's Elliott location offers bed space from \$14 to \$17, with no international passport required. An army of hotel chains, with rooms lacking that funky beach flavor, can be found a couple of miles inland (east on the Interstate 8) at the appropriately named Hotel Circle.

#### Things To Do:

Ocean Beach is home to a beautiful new, city-run skateboard park at Robb Field -- in fact, it's the first thing you'll see as you are coming into town. It's open everyday, costs five bucks a day or \$30 per year, and pads are required. Also at Robb Field are public tennis courts, soccer fields, football fields and baseball diamonds. Just over the point in Shelter Island is a large collection of deep-sea fishing outfits that run from summer through fall; this requires a bit of planning because most runs leave at night and last longer than 24 hours. Whale-watching tours launch out of Shelter Island in spring. At the end of Catalina Boulevard is the small, but stately, Cabrillo National Monument. From the lighthouse here, you can see all of San Diego Bay, the submarine base, downtown SD, Mexico and the vast Pacific. This is also a great place to watch for whales (March), and there is easy access to tide pools at the end of the point. To see marine life in captivity, the overpriced and overrated Sea World is within spitting distance of Ocean Beach. Free Willy.

#### Sunset Cliffs

#### Places To Eat:

See Ocean Beach "Places to Eat" entry.

#### Places To Stay:

The best bet is to stay in Ocean Beach. There's a handful of small beach hotels, and at 4961 Newport Ave. -- the main drag -- there's a backpacker's hostel offering dorm-style rooms from \$15 to \$19. Proof of international travel is required to stay at the hostel (800-339-7263). In Point Loma, at 3790 Udall, Hostelling International's Elliott location offers bed space from \$14 to \$17 -- no need for proof of international travel.

#### Things To Do:

Ocean Beach is home to a beautiful, city-run skateboard park at Robb Field -- in fact, it's the first thing you'll see as you are coming into town. It's open everyday, both cash and pads are required. Also at Robb Field are public tennis courts, soccer fields, football fields and baseball diamonds. Just over the point in Shelter Island is a large collection of deep-sea fishing outfits that run from summer through fall; this requires a bit of planning because most runs leave at night and last longer than 24 hours. Whale-watching tours launch out of Shelter Island in spring. At the end of Catalina Boulevard is the small, but stately, Cabrillo National Monument. From the lighthouse here, you can see all of San Diego Bay, the submarine base, downtown SD, Mexico and the vast Pacific. This is also a great place to watch for whales (March), and there is easy access to tide pools at the end of the point. To see marine life in captivity, the overpriced and overrated Sea World is within spitting distance of Ocean Beach. Free Willy.

#### Coronado Beach

## **Imperial Pier NS**

#### Places To Eat:

For unknown reasons, every fast-food chain on the ocean planet has established a location on Palm Avenue, and you will pass them, in wide-eyed amazement, on your way to the beach. For a view of Point Loma, downtown SD and the Coronado Islands, try the Tin Fish at the end of the Imperial Beach Pier (619-628-8414).

#### Places To Stay:

The Seacoast Inn, on the beach just north of the pier, charges from \$80 to \$145 a room, depending on the room's size and location (619-424-7556). The Super 8 (619-575-4421), on industrial-looking Palm Avenue, has rooms ranging from \$49 to \$79. A wise choice might be the Hostelling International location on the corner of 5th and Market in downtown San Diego's Gaslamp Quarter. Room space goes for \$17 to \$19, and the hostel is near downtown nightlife, the trolley and the train station.

#### Things To Do:

IB is the sleepiest beach community in the county. Bird watching at the Tijuana River Estuary, along the beach at the end of Seacoast Drive, is one of best games going. Luckily, downtown SD and Tijuana are just minutes away, north or south on the Interstate 5, and both offer a plethora of things to do. Check out Balboa Park, just north of downtown SD, or Revolution Street in Tijuana. If you're still bored with the options these cities offer, you're probably just boring.

#### Imperial Pier SS

#### Places To Eat:

For unknown reasons, every fast-food chain on the ocean planet has established a location on Palm Avenue, and you will pass them, in wide-eyed amazement, on your way to the beach. For a view of Point Loma, downtown SD and the Coronado Islands, try the Tin Fish at the end of the Imperial Beach Pier (619-628-8414).

#### Places To Stay:

The Seacoast Inn, on the beach just north of the pier, charges from \$80 to \$145 a room, depending on the room's size and location (619-424-7556). The Super 8 (619-575-4421), on industrial-looking Palm Avenue, has rooms ranging from \$49 to \$79. A wise choice might be the Hostelling International location on the corner of 5th and Market in downtown San Diego's Gaslamp Quarter. Room space goes for \$17 to \$19, and the hostel is near downtown nightlife, the trolley and the train station.

#### Things To Do:

IB is the sleepiest beach community in the county. Bird watching at the Tijuana River Estuary, along the beach at the end of Seacoast Drive, is one of best games going. Luckily, downtown SD and Tijuana are just minutes away, north or south on the Interstate 5, and both offer a plethora of things to do. Check out Balboa Park, just north of downtown SD, or Revolution Street in Tijuana. If you're still bored with the options these cities offer, you're probably just boring.

Tijuana Slough

# **Local Surf Shops And Schools**

## **Surf Shops**

Billabong Aloha Beach Camp - San Clemente

647 Camino De Los Mares #108-202

San Clemente, Ca 92673 Phone: (949)481-7222

Email: alohabeachcamp@cox.net

Web: Go To Web Site

**Russell Shop** 

2280 Newport Blvd Newport Beach, CA 92663 Phone: 949 673 5871

Email: russellsurfboards@gmail.com

Web: Go To Web Site

SurfRandy.com

1501 S. Pacific Oceanside, CA 92057 Phone: 760-575-4113 Email: randy@surfrandy.com

Web: Go To Web Site

**Aloha School of Surfing** 

31306 Brooks Street Laguna Beach, CA 92651 Phone: (949) 355-9814

Email: Jamo@AlohaSchoolofSurfing.com

Web: Go To Web Site

**Asylum Surf Shop** 

310 Mission Ave Oceanside, CA 92054 Phone: 7607220616

Email: rhodel@asylumboardshop.com

Web: Go To Web Site

**BC SURF SHOP** 

222 N. El Camino Real San Clemente , CA 92672 Phone: (949) 498-9085

Email: melanie@bcsurfonline.com

Web: Go To Web Site

**Beach Gofers** 

125 S. Coast Hwy. Oceanside , CA 92049 Phone: 760-213-2455

**Becker Surfboards** 

927 S. Coast Highway Encinitas, CA 92024 Phone: 760-633-1296

 ${\bf Email: surfboards@beckersurf.com}$ 

Web: Go To Web Site

Becker Surfboards, Inc. (Mission Viejo)

28251 Marguerite Pkwy Mission Viejo, CA 92691 Phone: 949-364-2665

Email: surfboards@beckersurf.com

Web: Go To Web Site

Bernice Ayer Middle School Surf Club & Team

**Overnight Surf Camp** 

3969 jewell st san diego , CA 92109 Phone: 877 7873101

Email: info@overnightsurfcamp.com

Web: Go To Web Site

**Pacific Beach Surf School** 

4150 Mission Blvd. Suite 161 San Diego, CA 92109 Phone: 1.858.373.1138

Email: info@pacificbeachsurfschool.com

Web: Go To Web Site

**Pacific Surf School** 

721 Ormond Ct. San Diego, CA 92109 Phone: 858.488.2685

Email: pacificsurf@pacificsurf.org

Web: Go To Web Site

Paddle Surf Warehouse- Dana Point

34200 Pacific Coast Hwy Dana Point, CA 92629 Phone: 949.488.8041

Padle Surf Warehouse- Costa Mesa

643 W. 17th

Costa Mesa, CA 92626 Phone: 949.574.5897

Patagonia Cardiff

2185 San Elijo Ave Cardiff, CA 92007 Phone: 760-634-9886

Email: store\_cardiff@patagonia.com

Web: Go To Web Site

**Peter Glenn Of Vermont** 

2700 West Coast Highway Newport beach , CA 92659

Plumeria Surfboards

130 Aberdeen Dr. Cardiff By The Sea, CA 92007

Phone: 760-479-0080

**Progression Surf Shop** 

828 n. coast hwy. 101 leucadia, CA 92024 Phone: 760-942-2088

Email: info@progressionsurf.com

Web: Go To Web Site

**PureGlass Surfboard Manufacturing & Supplies** 

1777 Placentia Ave Costa Mesa, CA 92627 Phone: 949-548-2912

Email: Boards@pureglass.com

Web: Go To Web Site

Quiver Boardworks

San Clemente, CA 92673 Email: GLHeinrich@capousd.org

Web: Go To Web Site

Billabong Eli Howard Surf School

P.O. Box 231741 Encinitas, CA 92023 Phone: 760-809-3069 Email: info@elihoward.com Web: Go To Web Site

Billabong Safari Surf School

2102 sorrento dr. Oceanside, CA 92056 Phone: 866-433-3355

Email: info@safarisurfschool.com

Web: Go To Web Site

Billabong Surfari (San Diego)

3740 Mission Boulevard San Diego, CA 92109 Phone: 858-337-3287 Email: rick@surfarisurf.com Web: Go To Web Site

**Bob's Mission Surf** 

4320 Mission Blvd. San Diego, CA 92109 Phone: (858) 483-8837 Email: info@missionsurf.com

Web: Go To Web Site

**Bunker Board Shops** 

4050 Mission Blvd San Diego, CA 92109 Phone: 858-488-7412 Email: marciozouvi@gmail.com

Mala Oa Ta Mala O'ta

Web: Go To Web Site

**Carlsbad Pipelines** 

2975 "A" Carlsbad Blvd Carlsbad, CA 92008 Phone: (760) 729-4423

Email: carlsbadpipelines@sbcglobal.net

**Chick Sticks Surf School** 

412 Los Arbolitos Blvd Oceanside, CA 92058 Phone: 760-908-8600

 ${\bf Email: chick stick sgirl@aol.com}$ 

Web: Go To Web Site

Christian Overnight Surf Camp- OC

255 Oak Street Laguna Beach, CA 92651 Phone: 949.497.5918

Email: chris@soulsurfingschool.com

Web: Go To Web Site

**Clairemont Surf Shop** 

6393 Balboa Avenue San diego , CA 92111 Phone: 858-292-1153

Email: clairemontsurf@sbcglobal.net

Web: Go To Web Site

1815 Coast HWY 101 Oceanside, CA 92054 Phone: 760-433-4420

Email: chhris@quiverboardworks.com

Web: Go To Web Site

Rancho Del Mar Surf Camp

P.O. Box 314 Del Mar , CA 92014

Phone: 619.507.3588

Email: seth@ranchodelmarsurfcamp.com

Web: Go To Web Site

Raw Skin Surf N' Sport

2796 Carlsbad Blvd Carlsbad, CA 92008 Phone: 760 434-1122 Email: info@rawskinsurf.com

Web: Go To Web Site

Razor Reef

1690 Placentia Avenue Unit E Costa Mesa, CA 92627 Phone: 949-706-9383 Email: info@razorreef.com

Web: Go To Web Site

Real Surf Shop

1101 S. Coast Hwy Oceanside, CA 92054 Phone: (760) 754-0670 Web: Go To Web Site

**Rip Curl Surf Center** 

3801 S. El Camino Real San Clemente , CA 92673 Phone: 949-498-4920 Web: Go To Web Site

**Ruckus Enterprises** 

7074 Ivey Vista Way Oceanside, CA 92057 Phone: 310.531.2552 Email: kgustavs@ucsd.edu

**Rusty Boardhouse** 

2170 Avenida De La Playa La Jolla, CA 92037 Phone: 858-551-0262 Web: Go To Web Site

**Rusty Surf School** 

Pacific Beach San Diego, CA 92109 Phone: 858-274-1843 Web: Go To Web Site

**Rusty Surfboards** 

201 15th Street
Del Mar , CA 92014
Phone: 858-259-3200
Email: info@rustydelmar.com

Web: Go To Web Site

**RW / Whitlock Surf Experience** 

2601 State Street

**Clear Water Glassing** 

1835 Whittier ave. Costa Mesa, CA 92627 Phone: 949) 642-3806 Email: raypromer@yahoo.com

Coconut Peet's Surfboard Repair and Trading Co.

4104-4050 Voltaire Street San Diego, CA 92107 Phone: (619) 224-2010 Email: billyburns25@yahoo.com

Cola's Surf Camp

Shore Cliffs

San Clemente, CA 92673 Phone: 949-636-1419 Email: cola4surf@mac.com Web: Go To Web Site

Colas's Surf Camp

5404 camino Mojado San Clemente, CA 92673 Phone: 19496361419 Email: cola4surf@yahoo.com

Web: Go To Web Site

**Cole Surfboards** 

129 Calle De Los Molinos San Clemente, CA 92672 Phone: 949 940-9044 Email: colesurf@sbcglobal.net

Web: Go To Web Site

Costa Azul Int.

689 South Coast Hwy Laguna Beach, CA 92651 Phone: 949.497.1423 Email: rod@costaazul.net Web: Go To Web Site

**Dean Miller Surf Bedding** 

33511 Nancy Jane Court Dana Point , CA 92629 Phone: (949) 545 - 6730

Email: deanmillersheets@yahoo.com

Web: Go To Web Site

Degree 33 Surfboards

7965 Silverton Ave St 1310 San Diego, CA 92126 Phone: (858) 693 3692 Email: surf@degree33.com

Web: Go To Web Site

Eli Howard Surf School

San Elijo State Beach Encinitas, CA 92024 Phone: 760-809-3069 Email: info@elihoward.com

Web: Go To Web Site

**Emerald City Surf** 

1118 Orange Ave. Coronado, CA 92118 Phone: 619-435-6677

Email: info@emeraldcitysurf.com

Calisbau, CA 92000 Phone: 760-994-0506

Email: whitlocksurfexperience@hotmail.com

Web: Go To Web Site

S.C. Boardroom

415 Avenida Pico San Clemente, CA 92672 Phone: 949-366-0199

Safari Surf School - Nosara, Costa Rica

32941 Vine Street Temecula, CA 92592 Phone: 951-667-7726

 ${\bf Email: mj@safarisurfschool.com}$ 

Web: Go To Web Site

San Clemente Surf Film Workshop

202 Avenida Cabrillo San Clemente, CA 92672 Phone: 949)492-0465

Email: laurel@sanclementefilmfestival.com

Web: Go To Web Site

San Clemente Surf School

221 Avenida Montalvo #C San Clemente, CA 92672 Phone: 949-334-7649

Email: sanclementesurf@gmail.com

Web: Go To Web Site

San Diego Surf Lessons

732 1/2 ormond ct San Diego , CA 92109 Phone: (858) 488-2685

Email: info@sandiegosurflessons.com

Web: Go To Web Site

San Diego Surf School

4850 Cass Street San Diego , CA 92109 Phone: 858-205-7683

Email: info@sandiegosurfingschool.com

Web: Go To Web Site

San Diego Surfboard Rentals

1640 Guy St

San Diego, CA 92103 Phone: 858-384-1140

Email: administrator@sdsurfboardrentals.com

Web: Go To Web Site

San Diego Surfing Academy

PO Box 866

Cardiff by the Sea, CA 92007 Phone: 800-447-7873

Email: info@surfingacademy.com

Web: Go To Web Site

Schmidt's Boardhouse

310 S. Twin Oaks Valley Road San marcos, CA 92096 Phone: 760-736-8845

**SoCal Surf Retreat** 

Carlsbad Village by-the-Sea

Carlsbad, CA 92008

Web: Go To Web Site

**Encinitas Surfboards** 

107 No. Highway 101 Encinitas, CA 92024 Phone: 760-753-0506 Web: Go To Web Site

**Endless Summer Adventures** 

2888 Mission Blvd San Diego, CA 92109 Phone: 1-888-372-4386

Email: endlesssummeradventures@gmail.com

Web: Go To Web Site

**Endless Summer Surf Camp** 

218 Calle De Anza San Clemente, CA 92672 Phone: 949-498-7862

Email: info@endlesssummersurfcamp.com

Web: Go To Web Site

Envirosurfer

151 Phoebe St. #B Encinitas, CA 92024 Phone: 888-901-0114

Email: brandon@envirosurfer.com

Web: Go To Web Site

**Executive Surfing Club** 

P. O. Box 180365 Coronado, CA 92178 Phone: 858.344.5336

Email: escteacher@sbcglobal.net

Web: Go To Web Site

Fluid Surf & Sport

979 Avenida Pico San Clemente , CA 92673 Phone: 949-366-3774

**Frog House** 

6908 West Coast Highway Newport beach, CA 92659 Phone: 949-642-5690 Web: Go To Web Site

Get a Life! Surf School & Lessons

700 Lido Park Dr. NewPort, CA 92663 Phone: 949-673-4168

Email: moorecomp@hotmail.com

Web: Go To Web Site

**Granite Surf** 

1719 E Madison Ave El Cajon, CA 92021 Phone: 619-334-8249

Email: neil@image-minded.com

Web: Go To Web Site

**Groundswell Surf Camps** 

208-B Calle De Los Molinos San Clemente, CA 92672 Phone: (949) 361-1740 Web: Go To Web Site Phone: 310-272-0552

Email: kervin@socalsurfretreat.com

Web: Go To Web Site

**Sol Boarding Supply** 

6902 La Jolla Blvd La jolla , CA 92037 Phone: 858-459-2594

Sol Surf Camp

22nd Street Beach Del Mar, CA 92014 Phone: 619-889-0404 Email: solsurf@earthlink.net

Web: Go To Web Site

South Bay Surf & Skate

523 Telegraph Canyon Road Chula vista , CA 91913 Phone: 619-482-7873

**South Coast Closeouts** 

1930 Bacon St. San Diego, CA 92107 Phone: (619) 223-7017 Web: Go To Web Site

South Coast Longboards

5037 Newport Ave. San Diego, CA 92107 Phone: 619-223-8808 Web: Go To Web Site

**South Coast Surf Shop** 

5023 Newport Ave. San Diego, CA 92107 Phone: 619-223-7017 Web: Go To Web Site

**South Coast Wahines** 

4500 Ocean Blvd San Diego, CA 92109 Phone: 858-273-7600 Web: Go To Web Site

**South Coast Windansea** 

740 Felspar Suite A San Diego, CA 92109 Phone: 858-483-7660 Web: Go To Web Site

Steve Pinner Surf Instruction

1521 Neptune Ave. Encinitas, CA 92024 Phone: 760-944-9804 Email: webmeister@cox.net Web: Go To Web Site

Sunova Surfboards 1378 Logan Ave, Ste. B Costa Mesa, CA 92626 Phone: 310-439-8026

Email: matthewjesef@gmail.com

Web: Go To Web Site

Surf Camp San Diego

Hansen Surfboards

1105 S. Coast Hwy 101 Encinitas, CA 92024 Phone: 800-480-4754 Email: cs@hansensurf.com Web: Go To Web Site

**Infinity Surf** 

24382 Del Prado Dana Point , CA 92629 Phone: 949-661-6699 Email: infinsurf@aol.com Web: Go To Web Site

Isle Surfboards

340 W. 26th St., Ste H National City, CA 91950 Phone: 888-569-7873

Email: service@islesurfboards.com

Web: Go To Web Site

Jack's Surfboards (Corona Del Mar)

900 Avocado

Corona Del Mar , CA 92660 Phone: 1.949.718.0001

Email: customer-service@jackssurfboards.com

Web: Go To Web Site

Jack's Surfboards (Dana Point)

34320 Pacific Coast Highway Suite C

Dana Point, CA 92629 Phone: 1.949.276.8080

Email: customer-service@jackssurfboards.com

Web: Go To Web Site

Jack's Surfboards (Irvine)

5581 Alton Pkwy Irvine, CA 92618 Phone: 1.949.242.7020

 ${\bf Email: customer-service@jackssurfboards.com}$ 

Web: Go To Web Site

Jack's Surfboards (Newport beach)

2727 Newport Blvd. Newport beach , CA 92663 Phone: 949-673-2300

Email: customer-service@jackssurfboards.com

Web: Go To Web Site

jed nollsurfboards and gallery

1709 N, El Camino Real Ste.B san clemente , CA 92672 Phone: 949 369 6500

Email: info@jednollsurfboards.com

K5 Surf & Sport

280 N El Camino Real Encinitas , CA 92024 Phone: 760-436-6613

Kahuna Bob's Surf School

2526 Woodlands Way Oceanside, CA 92054 Phone: 760 721 7700 Email: bob@kahunabob.com 735 santa clara place San Diego, CA 92109 Phone: 619-819-2089

Email: surf@surfcampsandiego.com

Web: Go To Web Site

Surf Diva Surf School & Shop

2160 Avenida de la Playa La Jolla, CA 92037 Phone: 858-454-8273 Email: askadiva@surfdiva.com

Web: Go To Web Site

**Surf Hut** 

710 Seacoast Drive, Suite D Imperial beach, CA 91932 Phone: 619-575-7873

Surf Lessons San Diego

732 Ormond Court San Diego, CA 92109 Phone: (858) 605-0873

Email: surf@surflessonsandiego.com

Web: Go To Web Site

Surf Munkey

13223 Black Mtn Rd #1-226 San Diego, CA 92129 Phone: (877) 686-5397 Email: info@surfmunkey.com

Web: Go To Web Site

Surf Ride Boardshop (Oceanside)

1909 South Coast Highway Oceanside, CA 92049 Phone: 760-433-4020 Email: info@surfride.com Web: Go To Web Site

Surf Ride Boardshop (Solana Beach)

325 North Highway 101 Solana Beach, CA 92075 Phone: (858) 755-0858 Email: info@surfride.com Web: Go To Web Site

**Surf Ride Surf School** 

1609 Ord Way Oceanside, CA 92056 Phone: (866) 594-7873 Email: surfschool@surfride.com

Web: Go To Web Site

Surf Savvy School

2218 Vallecitos La Jolla, CA 92037 Phone: 858-459-4790 Web: Go To Web Site

Surf Skate Supply

1815 South El Camino Real San Clemente, CA 92672 Phone: 949-369-7873 Email: surfskatesupply@att.net

Web: Go To Web Site

**Kennedy Surf Co** 

5265 Silkwood Drive Oceanside, CA 92056 Phone: (949) 933-3831 Email: kennedysurfco@att.net

Web: Go To Web Site

Killer Dana Dana Point

24621 Del Prado Dana Point, CA 92629 Phone: (949) 489-8380 Web: Go To Web Site

Laguna Beach Surf School

1088 South Coast Highway Laguna Beach, CA 92651 Phone: 949-280-3005

Email: surfschool.lagunabeach@gmail.com

Web: Go To Web Site

Laguna Surf & Sport

1088 So. Coast Highway Laguna beach , CA 92651 Phone: 949-497-7000

Email: customerservice@surfandsport.com

Web: Go To Web Site

Laguna Surf & Sport

26741 ALISO CREEK RD #F Aliso vejo, CA 92656 Phone: (949) 360-6495

Email: customerservice@surfandsport.com

Web: Go To Web Site

Learn to surf with Heather

1380 N Pacific St Oceanside , CA 92058 Phone: 760-729-5482

Email: heathertpine@yahoo.com

Web: Go To Web Site

Leucadia Surf School

North San Diego County, CA 92024

Phone: (760) 635-SURF

Email: SURF@LEUCADIASURFSCHOOL.COM

Web: Go To Web Site

Maui Surf Academy

Swami's @ Sea Cliff County Park

Encinitas, CA 92024 Phone: 760-525-6186

Email: mauisurfacademy@gmail.com

Web: Go To Web Site

Menhune Surf

7486 La Jolla Blvd 511 La Jolla, CA 92037 Phone: (858) 663-7299 Email: surf@menehunesurf.com

Web: Go To Web Site

**Mission Bay Aquatic Center** 

1001 Santa Clara Place Mission Beach, CA 92109 Phone: 8584881000 **Surt Supply Company** 

291 Roymar Rd Oceanside, CA 92058 Phone: 760-722-1666

Email: sales@fiberglasssource.com

Web: Go To Web Site

**Surfer Girls** 

732 Santa Clara Place San Diego, CA 92109 Phone: 858.427.0644

Email: info@alohasurfergirls.com

Web: Go To Web Site

Surfer Sam's World Famous Surf School

347 W. Wilson St. Costa Mesa, CA 92627 Phone: 714-651-9851

Email: saltwatersamc@gmail.com

Web: Go To Web Site

**Surfin Fire** 

6714 Lemon Leaf Dr. Carlsbad, CA 92009 Phone: (760) 438-0538 Email: jp@surfinfire.com Web: Go To Web Site

Surfindian

4652 Mission Boulevard San Diego, CA 92109 Phone: 858-412-5334 Email: chris@surfindian.com

Web: Go To Web Site

Surfside Sports

233 East 17th St Costa Mesa, CA 92627 Phone: (949) 645-4624

Email: customerservice@surfsidesports.com

Web: Go To Web Site

Thalia Surf Shop

915 S. Coast Hwy Laguna Beach, CA 92651 Phone: 949-497-3292 Email: nick@thaliasurf.com

Web: Go To Web Site

The Academy by the Sea

2605 Carlsbad Blvd. Carlsbad, CA 92008 Phone: 760-434-7564 Email: summer@abts.com Web: Go To Web Site

The Green Room Surf Shop

4525 West Coast Hwy Newport Beach, CA 92663 Phone: 949.548.3688 Web: Go To Web Site

The Next Wave - Progressive Surf

4918 Pacifica Drive San Diego, CA 92109 Phone: 877 NXT WAVE Fmail: info@nextwaveusa.com

Email: mbac@sdsu.edu Web: Go To Web Site

Mitch's Surf Shop

631 Pearl Street La Jolla, CA 92037 Email: mitchslj@gmail.com

**Momentum Surfboards** 

Newport Beach, CA 92660 Phone: 949.838.4537

Email: matt@momentumsurfboards.com

Web: Go To Web Site

**More Waves** 

33791 Malaga Dr. A Dana Point, CA 92629 Phone: 949 633 0435 Email: info@morewaves.com

Web: Go To Web Site

**Newport Surf Camp** 

Newport Beach, CA 92627 Phone: 1-866-SURF-CAMP

Web: Go To Web Site

**Newport Surf School** 

P.O. Box 843

Corona Del Mar, CA 92625 Phone: 949-760-1430

Email: info@newportsurfschool.com

Web: Go To Web Site

Nine Star (Mission Viejo)

27741 Crown Valley Pkwy. Mission Viejo, CA 92691 Phone: 949-367-9993

Web: Go To Web Site

Noah Ka Oi (Hawaiian Pro Designs)

P.O. Box 4481 Carlsbad, CA 92018 Email: info@noahkaoi.com Web: Go To Web Site

**OC Surf Shop** 

34255 PCH Unit 112 Dana Point, CA 92629 Phone: 888-662-7477

Email: info@myocsurflesson.com

Web: Go To Web Site

Ocean Beach Surf & Skate

4976 Newport Avenue San Diego, CA 92107 Phone: 619) 225-0674 Email: obsurfshop@yahoo.com

Web: Go To Web Site

ocean experience surf school

4881 Newport Ave. San Diego, CA 92107 Phone: 619-225-0674 Email: OBsurfshop@yahoo.com Web: Go To Web Site

**Toes On The Nose** 

276 South Coast Highway Laguna beach , CA 92651 Phone: 949-494-4988 Email: toesshop@yahoo.com

Web: Go To Web Site

**Trestles Surf Seconds** 

3011 S. El Camino Real San clemente, CA 92673 Phone: 949-498-7474

Uncle Mike's 21-13 Surfboards

1943 S. Tremont St. Oceanside, CA 92054 Phone: 760-721-7346 Email: Info@21-13.com Web: Go To Web Site

**Volcom presents Summer Soul Surf Camp** 

63 pico plaza #292 San Clemente, CA 92672 Phone: 1-800-522-1352

Email: info@summersoulsurfcamp.com

Web: Go To Web Site

Walking on Water Christian Surf Camps

5928 Balfour Ct Suite C Carlsbad, CA 92008 Phone: 760.438.1111

Email: info@walkingonwater.com

Web: Go To Web Site

**Wavelines** 

11658 Carmel Mnt. Rd #132 San diego, CA 92111 Phone: 858-675-9696

Email: wavelines@sbcglobal.net

Web: Go To Web Site

wbsurfing

po box 111

solana beach, ca 92075 Phone: 858 792 9486 Email: wbsurfing@gmail.com

Web: Go To Web Site

Wind an Sea Surfboards

3780 Mission Blvd. Mission Beach, CA 92109 Phone: (858) 488-9374

Email: windanseasurfboards@hotmail.com

Windigo Surfboards

456 Via Del Norte Oceanside, CA 92058 Phone: (760)439-8000

Email: barry@windigointernational.com

Web: Go To Web Site

XTR Surf Ship

230 Via De Momte Oceanside, ca 92054 Phone: 760-722-8161

Web: Go To Web Site

Oceancalls Surf Co. 300 Carlsbad Village Drive Carlsbad, CA 92009 Phone: (760) 434-4840

**Old Town Surf Company** 

2515 San Diego Avenue San Diego , CA 92111 Phone: 619-574-7873

**On-The-Go Travel Surf** 

225 Melrose Ave. #4 Encinitas, CA 92024 Phone: 858-717-0735 Email: justin@otgsurf.com Web: Go To Web Site Email: JAVIER@EPOXYSURFBOARDS.COM

**Zig Zag Production** 

27071 Cabot Road, Ste# 104 Laguna hills , CA 92653 Phone: 949-367-9191

## **Surf Schools**

Billabong Aloha Beach Camp - San Clemente

647 Camino De Los Mares #108-202 San Clemente, Ca 92673 Phone: (949)481-7222 Email: alohabeachcamp@cox.net

Web: Go To Web Site

**Russell Shop** 

2280 Newport Blvd Newport Beach, CA 92663 Phone: 949 673 5871

Email: russellsurfboards@gmail.com

Web: Go To Web Site

SurfRandy.com

1501 S. Pacific Oceanside, CA 92057 Phone: 760-575-4113 Email: randy@surfrandy.com

Web: Go To Web Site

Aloha School of Surfing

31306 Brooks Street Laguna Beach, CA 92651 Phone: (949) 355-9814

Email: Jamo@AlohaSchoolofSurfing.com

Web: Go To Web Site

**Asylum Surf Shop** 

310 Mission Ave Oceanside, CA 92054 Phone: 7607220616

Email: rhodel@asylumboardshop.com

Web: Go To Web Site

**BC SURF SHOP** 

222 N. El Camino Real San Clemente , CA 92672 Phone: (949) 498-9085

Email: melanie@bcsurfonline.com

Web: Go To Web Site

**Beach Gofers** 

125 S. Coast Hwy.

**Overnight Surf Camp** 

3969 jewell st san diego , CA 92109 Phone: 877 7873101

Email: info@overnightsurfcamp.com

Web: Go To Web Site

**Pacific Beach Surf School** 

4150 Mission Blvd. Suite 161 San Diego, CA 92109 Phone: 1.858.373.1138

Email: info@pacificbeachsurfschool.com

Web: Go To Web Site

**Pacific Surf School** 

721 Ormond Ct. San Diego, CA 92109 Phone: 858.488.2685

Email: pacificsurf@pacificsurf.org

Web: Go To Web Site

Paddle Surf Warehouse- Dana Point

34200 Pacific Coast Hwy Dana Point , CA 92629 Phone: 949.488.8041

Padle Surf Warehouse- Costa Mesa

643 W. 17th

Costa Mesa, CA 92626 Phone: 949.574.5897

Patagonia Cardiff

2185 San Elijo Ave Cardiff, CA 92007 Phone: 760-634-9886

Email: store\_cardiff@patagonia.com

Web: Go To Web Site

**Peter Glenn Of Vermont** 

2700 West Coast Highway Newport beach, CA 92659

Plumeria Surfboards

130 Aberdeen Dr.

Oceanside, CA 92049 Phone: 760-213-2455

**Becker Surfboards** 

927 S. Coast Highway Encinitas, CA 92024 Phone: 760-633-1296

Email: surfboards@beckersurf.com

Web: Go To Web Site

Becker Surfboards, Inc. (Mission Viejo)

28251 Marguerite Pkwy Mission Viejo, CA 92691 Phone: 949-364-2665

Email: surfboards@beckersurf.com

Web: Go To Web Site

Bernice Ayer Middle School Surf Club & Team

San Clemente, CA 92673 Email: GLHeinrich@capousd.org

Web: Go To Web Site

**Billabong Eli Howard Surf School** 

P.O. Box 231741 Encinitas, CA 92023 Phone: 760-809-3069 Email: info@elihoward.com Web: Go To Web Site

Billabong Safari Surf School

2102 sorrento dr. Oceanside, CA 92056 Phone: 866-433-3355

Email: info@safarisurfschool.com

Web: Go To Web Site

Billabong Surfari (San Diego)

3740 Mission Boulevard San Diego, CA 92109 Phone: 858-337-3287 Email: rick@surfarisurf.com Web: Go To Web Site

**Bob's Mission Surf** 

4320 Mission Blvd. San Diego, CA 92109 Phone: (858) 483-8837 Email: info@missionsurf.com

Web: Go To Web Site

**Bunker Board Shops** 

4050 Mission Blvd San Diego, CA 92109 Phone: 858-488-7412

Email: marciozouvi@gmail.com

Web: Go To Web Site

**Carlsbad Pipelines** 

2975 "A" Carlsbad Blvd Carlsbad, CA 92008 Phone: (760) 729-4423

Email: carlsbadpipelines@sbcglobal.net

**Chick Sticks Surf School** 

412 Los Arbolitos Blvd

Cardiff By The Sea, CA 92007 Phone: 760-479-0080

**Progression Surf Shop** 

828 n. coast hwy. 101 leucadia, CA 92024 Phone: 760-942-2088

Email: info@progressionsurf.com

Web: Go To Web Site

**PureGlass Surfboard Manufacturing & Supplies** 

1777 Placentia Ave Costa Mesa, CA 92627 Phone: 949-548-2912 Email: Boards@pureglass.com

Web: Go To Web Site

**Quiver Boardworks** 

1815 Coast HWY 101 Oceanside, CA 92054 Phone: 760-433-4420

Email: chhris@quiverboardworks.com

Web: Go To Web Site

Rancho Del Mar Surf Camp

P.O. Box 314 Del Mar , CA 92014 Phone: 619.507.3588

Email: seth@ranchodelmarsurfcamp.com

Web: Go To Web Site

Raw Skin Surf N' Sport

2796 Carlsbad Blvd Carlsbad, CA 92008 Phone: 760 434-1122 Email: info@rawskinsurf.com

Web: Go To Web Site

Razor Reef

1690 Placentia Avenue Unit E Costa Mesa, CA 92627 Phone: 949-706-9383 Email: info@razorreef.com Web: Go To Web Site

**Real Surf Shop** 

1101 S. Coast Hwy Oceanside, CA 92054 Phone: (760) 754-0670 Web: Go To Web Site

**Rip Curl Surf Center** 

3801 S. El Camino Real San Clemente , CA 92673 Phone: 949-498-4920 Web: Go To Web Site

Ruckus Enterprises

7074 Ivey Vista Way Oceanside, CA 92057 Phone: 310.531.2552 Email: kgustavs@ucsd.edu

Rusty Boardhouse

2170 Avenida De La Playa La Jolla, CA 92037

Oceanside, CA 92058 Phone: 760-908-8600 Email: chicksticksgirl@aol.com

Web: Go To Web Site

Christian Overnight Surf Camp- OC

255 Oak Street

Laguna Beach, CA 92651 Phone: 949.497.5918

Email: chris@soulsurfingschool.com

Web: Go To Web Site

**Clairemont Surf Shop** 

6393 Balboa Avenue San diego , CA 92111 Phone: 858-292-1153

Email: clairemontsurf@sbcglobal.net

Web: Go To Web Site

**Clear Water Glassing** 

1835 Whittier ave. Costa Mesa, CA 92627 Phone: 949) 642-3806 Email: raypromer@yahoo.com

Coconut Peet's Surfboard Repair and Trading Co.

4104-4050 Voltaire Street San Diego, CA 92107 Phone: (619) 224-2010 Email: billyburns25@yahoo.com

Cola's Surf Camp

Shore Cliffs

San Clemente, CA 92673 Phone: 949-636-1419 Email: cola4surf@mac.com Web: Go To Web Site

Colas's Surf Camp

5404 camino Mojado San Clemente, CA 92673 Phone: 19496361419 Email: cola4surf@yahoo.com

Web: Go To Web Site

**Cole Surfboards** 

129 Calle De Los Molinos San Clemente, CA 92672 Phone: 949 940-9044

Email: colesurf@sbcglobal.net

Web: Go To Web Site

Costa Azul Int.

689 South Coast Hwy Laguna Beach, CA 92651 Phone: 949.497.1423 Email: rod@costaazul.net Web: Go To Web Site

**Dean Miller Surf Bedding** 

33511 Nancy Jane Court Dana Point , CA 92629 Phone: (949) 545 - 6730

Email: deanmillersheets@yahoo.com

Web: Go To Web Site

Degree 33 Surfboards

Phone: 858-551-0262 Web: Go To Web Site

**Rusty Surf School** 

Pacific Beach

San Diego, CA 92109 Phone: 858-274-1843 Web: Go To Web Site

**Rusty Surfboards** 

201 15th Street
Del Mar , CA 92014
Phone: 858-259-3200
Email: info@rustydelmar.com

Web: Go To Web Site

RW / Whitlock Surf Experience

2601 State Street Carlsbad, CA 92008 Phone: 760-994-0506

Email: whitlocksurfexperience@hotmail.com

Web: Go To Web Site

S.C. Boardroom

415 Avenida Pico San Clemente, CA 92672 Phone: 949-366-0199

Safari Surf School - Nosara, Costa Rica

32941 Vine Street Temecula, CA 92592 Phone: 951-667-7726

Email: mj@safarisurfschool.com

Web: Go To Web Site

San Clemente Surf Film Workshop

202 Avenida Cabrillo San Clemente, CA 92672 Phone: 949)492-0465

Email: laurel@sanclementefilmfestival.com

Web: Go To Web Site

San Clemente Surf School

221 Avenida Montalvo #C San Clemente, CA 92672 Phone: 949-334-7649

Email: sanclementesurf@gmail.com

Web: Go To Web Site

San Diego Surf Lessons

732 1/2 ormond ct San Diego , CA 92109 Phone: (858) 488-2685

Email: info@sandiegosurflessons.com

Web: Go To Web Site

San Diego Surf School

4850 Cass Street San Diego , CA 92109 Phone: 858-205-7683

Email: info@sandiegosurfingschool.com

Web: Go To Web Site

San Diego Surfboard Rentals

1640 Guy St

San Diego, CA 92103

7965 Silverton Ave St 1310 San Diego, CA 92126 Phone: (858) 693 3692 Email: surf@degree33.com Web: Go To Web Site

**Eli Howard Surf School** 

San Elijo State Beach Encinitas, CA 92024 Phone: 760-809-3069 Email: info@elihoward.com

Web: Go To Web Site

**Emerald City Surf** 

1118 Orange Ave. Coronado, CA 92118 Phone: 619-435-6677

Email: info@emeraldcitysurf.com

Web: Go To Web Site

**Encinitas Surfboards** 

107 No. Highway 101 Encinitas, CA 92024 Phone: 760-753-0506 Web: Go To Web Site

**Endless Summer Adventures** 

2888 Mission Blvd San Diego, CA 92109 Phone: 1-888-372-4386

Email: endlesssummeradventures@gmail.com

Web: Go To Web Site

**Endless Summer Surf Camp** 

218 Calle De Anza San Clemente, CA 92672 Phone: 949-498-7862

Email: info@endlesssummersurfcamp.com

Web: Go To Web Site

Envirosurfer

151 Phoebe St. #B Encinitas, CA 92024 Phone: 888-901-0114

Email: brandon@envirosurfer.com

Web: Go To Web Site

**Executive Surfing Club** 

P. O. Box 180365 Coronado, CA 92178 Phone: 858.344.5336

Email: escteacher@sbcglobal.net

Web: Go To Web Site

Fluid Surf & Sport

979 Avenida Pico San Clemente , CA 92673 Phone: 949-366-3774

Frog House

6908 West Coast Highway Newport beach , CA 92659 Phone: 949-642-5690 Web: Go To Web Site

Get a Life! Surf School & Lessons

1 110110. 000-004-1 140

Email: administrator@sdsurfboardrentals.com

Web: Go To Web Site

San Diego Surfing Academy

PO Box 866

Cardiff by the Sea, CA 92007 Phone: 800-447-7873

Email: info@surfingacademy.com

Web: Go To Web Site

Schmidt's Boardhouse

310 S. Twin Oaks Valley Road San marcos, CA 92096 Phone: 760-736-8845

**SoCal Surf Retreat** 

Carlsbad Village by-the-Sea

Carlsbad, CA 92008 Phone: 310-272-0552

Email: kervin@socalsurfretreat.com

Web: Go To Web Site

**Sol Boarding Supply** 

6902 La Jolla Blvd La jolla , CA 92037 Phone: 858-459-2594

Sol Surf Camp

22nd Street Beach Del Mar, CA 92014 Phone: 619-889-0404 Email: solsurf@earthlink.net

Web: Go To Web Site

South Bay Surf & Skate

523 Telegraph Canyon Road Chula vista , CA 91913 Phone: 619-482-7873

**South Coast Closeouts** 

1930 Bacon St. San Diego, CA 92107 Phone: (619) 223-7017 Web: Go To Web Site

South Coast Longboards

5037 Newport Ave. San Diego, CA 92107 Phone: 619-223-8808 Web: Go To Web Site

**South Coast Surf Shop** 

5023 Newport Ave. San Diego, CA 92107 Phone: 619-223-7017 Web: Go To Web Site

**South Coast Wahines** 

4500 Ocean Blvd San Diego, CA 92109 Phone: 858-273-7600 Web: Go To Web Site

South Coast Windansea

740 Felspar Suite A San Diego, CA 92109

700 Lido Park Dr. NewPort, CA 92663 Phone: 949-673-4168

Email: moorecomp@hotmail.com

Web: Go To Web Site

**Granite Surf** 

1719 E Madison Ave El Cajon, CA 92021 Phone: 619-334-8249

Email: neil@image-minded.com

Web: Go To Web Site

**Groundswell Surf Camps** 

208-B Calle De Los Molinos San Clemente, CA 92672 Phone: (949) 361-1740 Web: Go To Web Site

**Hansen Surfboards** 

1105 S. Coast Hwy 101 Encinitas, CA 92024 Phone: 800-480-4754 Email: cs@hansensurf.com Web: Go To Web Site

**Infinity Surf** 

24382 Del Prado Dana Point, CA 92629 Phone: 949-661-6699 Email: infinsurf@aol.com Web: Go To Web Site

Isle Surfboards

340 W. 26th St., Ste H National City, CA 91950 Phone: 888-569-7873

Email: service@islesurfboards.com

Web: Go To Web Site

Jack's Surfboards (Corona Del Mar)

900 Avocado

Corona Del Mar, CA 92660 Phone: 1.949.718.0001

Email: customer-service@jackssurfboards.com

Web: Go To Web Site

Jack's Surfboards (Dana Point)

34320 Pacific Coast Highway Suite C Dana Point, CA 92629

Phone: 1.949.276.8080

Email: customer-service@jackssurfboards.com

Web: Go To Web Site

Jack's Surfboards (Irvine)

5581 Alton Pkwy Irvine, CA 92618 Phone: 1.949.242.7020

Email: customer-service@jackssurfboards.com

Web: Go To Web Site

Jack's Surfboards (Newport beach)

2727 Newport Blvd. Newport beach, CA 92663 Phone: 949-673-2300

Email: customer-service@jackssurfboards.com

Phone: 858-483-7660 Web: Go To Web Site

**Steve Pinner Surf Instruction** 

1521 Neptune Ave. Encinitas, CA 92024 Phone: 760-944-9804 Email: webmeister@cox.net Web: Go To Web Site

Sunova Surfboards

1378 Logan Ave. Ste. B Costa Mesa, CA 92626 Phone: 310-439-8026

Email: matthewjesef@gmail.com

Web: Go To Web Site

Surf Camp San Diego

735 santa clara place San Diego, CA 92109 Phone: 619-819-2089

Email: surf@surfcampsandiego.com

Web: Go To Web Site

Surf Diva Surf School & Shop

2160 Avenida de la Playa La Jolla, CA 92037 Phone: 858-454-8273 Email: askadiva@surfdiva.com

Web: Go To Web Site

**Surf Hut** 

710 Seacoast Drive, Suite D Imperial beach, CA 91932 Phone: 619-575-7873

Surf Lessons San Diego

732 Ormond Court San Diego, CA 92109 Phone: (858) 605-0873

Email: surf@surflessonsandiego.com

Web: Go To Web Site

**Surf Munkey** 

13223 Black Mtn Rd #1-226 San Diego, CA 92129 Phone: (877) 686-5397 Email: info@surfmunkey.com

Web: Go To Web Site

Surf Ride Boardshop (Oceanside)

1909 South Coast Highway Oceanside, CA 92049 Phone: 760-433-4020 Email: info@surfride.com Web: Go To Web Site

Surf Ride Boardshop (Solana Beach)

325 North Highway 101 Solana Beach, CA 92075 Phone: (858) 755-0858 Email: info@surfride.com Web: Go To Web Site

**Surf Ride Surf School** 

1609 Ord Way

vved: Go to vved Site

jed nollsurfboards and gallery

1709 N, El Camino Real Ste.B san clemente , CA 92672 Phone: 949 369 6500

Email: info@jednollsurfboards.com

K5 Surf & Sport

280 N El Camino Real Encinitas, CA 92024 Phone: 760-436-6613

Kahuna Bob's Surf School

2526 Woodlands Way Oceanside, CA 92054 Phone: 760 721 7700 Email: bob@kahunabob.com

Kennedy Surf Co

5265 Silkwood Drive Oceanside, CA 92056 Phone: (949) 933-3831 Email: kennedysurfco@att.net

Web: Go To Web Site

Killer Dana Dana Point

24621 Del Prado Dana Point, CA 92629 Phone: (949) 489-8380 Web: Go To Web Site

Laguna Beach Surf School

1088 South Coast Highway Laguna Beach, CA 92651 Phone: 949-280-3005

Email: surfschool.lagunabeach@gmail.com

Web: Go To Web Site

Laguna Surf & Sport

1088 So. Coast Highway Laguna beach , CA 92651 Phone: 949-497-7000

 ${\bf Email: customers ervice@surfand sport.com}$ 

Web: Go To Web Site

Laguna Surf & Sport

26741 ALISO CREEK RD #F Aliso vejo , CA 92656 Phone: (949) 360-6495

Email: customerservice@surfandsport.com

Web: Go To Web Site

Learn to surf with Heather

1380 N Pacific St Oceanside , CA 92058 Phone: 760-729-5482

Email: heathertpine@yahoo.com

Web: Go To Web Site

**Leucadia Surf School** 

North San Diego County, CA 92024

Phone: (760) 635-SURF

Email: SURF@LEUCADIASURFSCHOOL.COM

Web: Go To Web Site

Oceanside, CA 92056 Phone: (866) 594-7873

Email: surfschool@surfride.com

Web: Go To Web Site

**Surf Savvy School** 

2218 Vallecitos La Jolla, CA 92037 Phone: 858-459-4790 Web: Go To Web Site

**Surf Skate Supply** 

1815 South El Camino Real San Clemente, CA 92672 Phone: 949-369-7873 Email: surfskatesupply@att.net

Web: Go To Web Site

**Surf Supply Company** 

291 Roymar Rd Oceanside, CA 92058 Phone: 760-722-1666

Email: sales@fiberglasssource.com

Web: Go To Web Site

**Surfer Girls** 

732 Santa Clara Place San Diego, CA 92109 Phone: 858.427.0644

Email: info@alohasurfergirls.com

Web: Go To Web Site

Surfer Sam's World Famous Surf School

347 W. Wilson St. Costa Mesa, CA 92627 Phone: 714-651-9851

Email: saltwatersamc@gmail.com

Web: Go To Web Site

Surfin Fire

6714 Lemon Leaf Dr. Carlsbad, CA 92009 Phone: (760) 438-0538 Email: jp@surfinfire.com Web: Go To Web Site

Surfindian

4652 Mission Boulevard San Diego, CA 92109 Phone: 858-412-5334 Email: chris@surfindian.com

Web: Go To Web Site

**Surfside Sports** 

233 East 17th St Costa Mesa, CA 92627 Phone: (949) 645-4624

Email: customerservice@surfsidesports.com

Web: Go To Web Site

Thalia Surf Shop

915 S. Coast Hwy Laguna Beach, CA 92651 Phone: 949-497-3292 Email: nick@thaliasurf.com Web: Go To Web Site

#### Maui Surf Academy

Swami's @ Sea Cliff County Park

Encinitas, CA 92024 Phone: 760-525-6186

Email: mauisurfacademy@gmail.com

Web: Go To Web Site

#### **Menhune Surf**

7486 La Jolla Blvd 511 La Jolla, CA 92037 Phone: (858) 663-7299

Email: surf@menehunesurf.com

Web: Go To Web Site

### **Mission Bay Aquatic Center**

1001 Santa Clara Place Mission Beach, CA 92109 Phone: 8584881000 Email: mbac@sdsu.edu Web: Go To Web Site

## Mitch's Surf Shop

631 Pearl Street La Jolla , CA 92037 Email: mitchslj@gmail.com

#### **Momentum Surfboards**

Newport Beach, CA 92660 Phone: 949.838.4537

Email: matt@momentumsurfboards.com

Web: Go To Web Site

## **More Waves**

33791 Malaga Dr. A Dana Point, CA 92629 Phone: 949 633 0435 Email: info@morewaves.com

Web: Go To Web Site

## **Newport Surf Camp**

Newport Beach, CA 92627 Phone: 1-866-SURF-CAMP Web: Go To Web Site

#### **Newport Surf School**

P.O. Box 843

Corona Del Mar, CA 92625 Phone: 949-760-1430

Email: info@newportsurfschool.com

Web: Go To Web Site

#### Nine Star (Mission Viejo)

27741 Crown Valley Pkwy. Mission Viejo, CA 92691 Phone: 949-367-9993 Web: Go To Web Site

#### Noah Ka Oi (Hawaiian Pro Designs)

P.O. Box 4481 Carlsbad, CA 92018 Email: info@noahkaoi.com Web: Go To Web Site

#### **OC Surf Shop**

#### The Academy by the Sea

2605 Carlsbad Blvd. Carlsbad, CA 92008 Phone: 760-434-7564 Email: summer@abts.com Web: Go To Web Site

### The Green Room Surf Shop

4525 West Coast Hwy Newport Beach, CA 92663 Phone: 949.548.3688 Web: Go To Web Site

## The Next Wave - Progressive Surf

4918 Pacifica Drive San Diego, CA 92109 Phone: 877 NXT WAVE

Email: info@nextwaveusa.com

Web: Go To Web Site

#### **Toes On The Nose**

276 South Coast Highway Laguna beach , CA 92651 Phone: 949-494-4988 Email: toesshop@yahoo.com

Web: Go To Web Site

#### **Trestles Surf Seconds**

3011 S. El Camino Real San clemente , CA 92673 Phone: 949-498-7474

### Uncle Mike's 21-13 Surfboards

1943 S. Tremont St. Oceanside, CA 92054 Phone: 760-721-7346 Email: Info@21-13.com Web: Go To Web Site

## **Volcom presents Summer Soul Surf Camp**

63 pico plaza #292 San Clemente, CA 92672 Phone: 1-800-522-1352

Email: info@summersoulsurfcamp.com

Web: Go To Web Site

## Walking on Water Christian Surf Camps

5928 Balfour Ct Suite C Carlsbad , CA 92008 Phone: 760.438.1111

Email: info@walkingonwater.com

Web: Go To Web Site

#### Wavelines

11658 Carmel Mnt. Rd #132 San diego , CA 92111 Phone: 858-675-9696

Email: wavelines@sbcglobal.net

Web: Go To Web Site

#### wbsurfing

po box 111

solana beach, ca 92075 Phone: 858 792 9486 Email: wbsurfing@gmail.com

Web: Go To Web Site

34255 PCH Unit 112 Dana Point, CA 92629 Phone: 888-662-7477

Email: info@myocsurflesson.com

Web: Go To Web Site

## Ocean Beach Surf & Skate

4976 Newport Avenue San Diego, CA 92107 Phone: 619) 225-0674

Email: obsurfshop@yahoo.com

Web: Go To Web Site

## ocean experience surf school

4881 Newport Ave. San Diego , CA 92107 Phone: 619-225-0674 Email: OBsurfshop@yahoo.com

Web: Go To Web Site

#### Oceancalls Surf Co.

300 Carlsbad Village Drive Carlsbad , CA 92009 Phone: (760) 434-4840

#### **Old Town Surf Company**

2515 San Diego Avenue San Diego , CA 92111 Phone: 619-574-7873

#### **On-The-Go Travel Surf**

225 Melrose Ave. #4
Encinitas, CA 92024
Phone: 858-717-0735
Email: justin@otgsurf.com
Web: Go To Web Site

#### Wind an Sea Surfboards

3780 Mission Blvd. Mission Beach, CA 92109 Phone: (858) 488-9374

Email: windanseasurfboards@hotmail.com

#### Windigo Surfboards

456 Via Del Norte Oceanside, CA 92058 Phone: (760)439-8000

Email: barry@windigointernational.com

Web: Go To Web Site

#### XTR Surf Ship

230 Via De Momte Oceanside, ca 92054 Phone: 760-722-8161

Email: JAVIER@EPOXYSURFBOARDS.COM

## **Zig Zag Production**

27071 Cabot Road, Ste# 104 Laguna hills , CA 92653 Phone: 949-367-9191

# **Surfline Tips And Tricks**

## What is LOLA anyway?

**LOLA is Surfline's computer modeling software** that is the engine behind all of the great forecasting products on Surfline. With the growth of the Internet, users have many choices for surf and weather information but most swell models and ocean related products are tailored for boating and marine interests - not for surfers. Surfline decided to build our own custom swell models and other forecasting products to be specifically tailored for surfers.

Our LOLA Global Swell Model uses the NOAA's Wavewatch III software, and we run these models in-house after inputting our own blend of wind information and other data to create LOLA's unique wave information. Running our own models at Surfline allows us to monitor the details of all swells at the highest possible resolution everywhere in the world, and allows LOLA to analyze each swell independently for the most accurate surf forecasting.

LOLA's Nearshore Model also calculates nearshore wave heights all along the coast after the affects of local bathymetry and other variables that can greatly modify the offshore swell transitioning into nearshore swell. Other great LOLA products include Custom Surf Alertsr, real-time buoy analysis, special swell tracking charts, and much more. Additional information about LOLA products and services are below.

**KNOW YOUR SPOTS** - Before we even consider using the Surfline forecast or other LOLA tools to score good surf, we need to know what to look for. We need to understand what kinds of swells and conditions favor the spots we want to surf. Every single surf spot has a "sweet zone" for swell-what it likes to create really good waves. It may be a specific swell direction within a few degrees, it may be a certain size or it may be a specific swell period interacting with the ocean floor bathymetry-but it's usually a combination of all of the above. Add to that the variation of tide and wind, and we literally have hundreds of different variables to calculate. But that's part of the magic of surfing and why good waves are so fleeting and hard to find. And it keeps us passionate about finding them.

For us to identify the Perfect Swell for our spot in the future, we need to learn everything we can about our spot on a "good" day to use as a reference. That "good" day might be today, a special day last week or even an epic day last year. When we happen to roll up on a "good" day, we need to do a little research. We need to observe the swell direction and best wave size, use a watch to time the swell period between successive waves at the spot, look at the tide, the wind, any additional swell directions that might be combining to create special waves and anything else that might be a contributing factor to the good surf.

Next, go to Surfline.com and review the current forecast information to learn all we can about the swell and the originating storm. Especially important information to consider is the LOLA swell model and buoy information for the local area to note the swell direction, size, and the swell period. Another good tip is to look at the past Surfline charts to try to identify the exact location of the storm that generated the swell. If the "good" day we're researching isn't today, but actually sometime over the last year, we can also go to the LOLA Archives on Surfline.com to retrieve the past swell and buoy information for that specific day. And then we write it all down. Now we know what to look for. And by monitoring the Surfline forecasts and LOLA, or by setting up a custom Surf Alertr, we'll know exactly when to expect another Perfect Swell.

#### WANT A FORECAST OF SURF AND CONDITIONS FOR TODAY, TOMORROW, OR NEXT WEEK?

The Surfline Forecast - Tell me when the swell is coming, how big it will be, and where the best waves will be. That's all most surfers want to know. The Surfline forecast does exactly that, but only after our forecast team analyzes a huge amount of information and then condenses it into a simple and easy to understand format. This is a detailed 7-10 Day regional surf forecast after reviewing all of the data, models, and information relative to the surfing conditions for the local region, developed by the most experienced surf forecast team in the world.

**3-Day LOLA Surf Spot Forecasts** - LOLA model surf forecasts for each surf spot within the region with calculated surf heights, swell directions and periods, and wind information over the next three days.

**4-Day Nearshore model** - Surfline's unique local wave model that calculates the nearshore wave heights everywhere along the coast after the interaction of the incoming swell with the ocean floor, local points of land, and offshore islands. Depending on the swell direction, period, and local bathymetry, wave heights can have huge local variations along the coast.

**7-Day LOLA Dashboard** - Surfline's regional LOLA swell model forecast that displays very detailed information about the surf heights and every independent swell due to arrive in the specific region over the next 7 days, as well as the local winds, tides, and weather. This 7-Day forecast will be the most up-to-date product in some areas where we may not have a Surfline forecast.

14-Day LOLA Forecast - Surfline's "forward looking" LOLA product that uses current and extended prognosis data to compile a virtual forecast for a specific region that extends out 14 days. This information is often based on

forecasted wind information in a future storm, which may not have even happened at the time of the forecast and is a great tool to follow and plan your calendar around future swells.

# WANT TO BE ALERTED WHEN SURF AND CONDITIONS ARE FORECASTED TO MEET YOUR SET CRITERIA FOR YOUR FAVORITE BREAK?

**Custom Surf Alerts** - Set up your own Surf Alertr for any of the thousands of surf spots throughout the world on Surfline. Users can develop their own custom criteria for LOLA forecasted surf and swell heights, swell directions, periods, wind speed and directions, etc. Set it up to email or text you daily or up to 5 days in advance when your criteria is met.

# WANT ADVANCED FORECASTING TOOLS TO FIND MORE INFORMATION OR TO CREATE YOUR OWN FORECASTS?

LOLA Real-Time Buoys - A unique buoy analysis software that monitors the real-time data from NOAA, CDIP, and other buoys. This product offers a higher resolution look inside of the typical significant wave height (SWH) report and analyzes all of the separate swells at the buoy location, into independent swell heights, directions, and swell periods. This is a Surfline proprietary product that is mandatory when using the buoys to accurately forecast the amount of swell that will reach the coast. Other buoy products typically only report a single significant wave height (SWH) at the buoy so we can't see all the different swells. A regional buoy summary with all of the swell breakdowns for each buoy is also available.

LOLA Virtual Buoys - Virtual Buoys (not real buoys) in 25,000 fixed coastal locations around the world using the LOLA Global Swell Model offering a detailed 7-Day surf, swell, and wind forecast for that location. Many other additional products are linked to each Virtual Buoy location like swell tracking charts, weather and wind information, water temperatures, and much more.

Custom Forecasts (Global Swell Tracker) - Using a Google Map interface a user can click on any point on Earth to develop a detailed 7-Day surf, swell, and wind forecast for that location. All of the additional Virtual Buoy products above will also be available for your custom location. A great tool for your secret out of the way locations.

**LOLA Surfline Charts** - These are swell tracking charts for specific local regions around the world that monitor storm and swell activity aimed for that specific location. These charts are an advanced forecasting product that many surfers like to use to formulate their own personal swell calculations to compare with the other forecasting products.

HurricaneTrak - The ultimate hurricane tracking tool for surfers using the power of LOLA within a Google map interface. You can zoom in and out of storms, display various layers of forecast information, and use rulers to see precisely where the storm is going and when the waves will arrive. Remember a great swell from a past hurricane? HurricaneTrak archives also allow users to compare hurricane tracks all the way back to the 1800's!

### A SPECIAL NOTE ABOUT FORECASTS, MODELS, AND SMOOTHIES

Models are similar to blenders. If we want to make a smoothie, we add all kinds of fruit, juice, and other great things into the blender to create our smoothie. If we add something that is rotten, we'll get a rotten smoothie. The same goes for models. Bad data in, bad data out, and we'll get a rotten forecast. As we know, wave generation is entirely dependent on the winds, and calculating the exact wind velocities, directions, and durations everywhere across the ocean is still an advancing science. Sometimes the wind data is wrong, and if we always had perfect winds the models would probably never miss a forecast.

One advantage of surf forecasting versus other types of forecasting is the final result will always be the true measure of a forecast's accuracy. The final swell size, direction, and swell period will all be clues to backtrack and confirm how accurate the original storm wind data was that was entered into the model. This method of validation allows us to tweak our LOLA models for better accuracy going forward. Also using real-time data from satellites and buoys, we can adjust the LOLA models on the fly to correct the forecasts immediately and long before the swell arrives.

But models can still be wrong from time to time, or they can produce conflicting information between models. And sometimes there are simply things that we as forecasters can see in the charts or other data that can't be clearly expressed in a model. As a result, the Surfline Forecast should always be viewed as the final word because it takes into account all of the variables, including the times when the models may be spitting out something that looks a little rotten.

#### MORE INFORMATION

For more info about waves, swell and wind, check out our SURFOLOGY 101 section online.

# **South San Diego Related Content**

## **USER GENERATED LOCAL PHOTOS**

More Local Photos | Upload Your Own Photos

#### **USER GENERATED LOCAL VIDEO**







Lowers with Matt

Sluggish summer

minute maid with Dane Reynolds

More Local Videos | Upload Your Own YouTube or Vimeo Videos

#### **RELATED SURFLINE SURF NEWS**

#### 12 MONTHS OF MOURNING

(10/22) One year later, shark attack victim's friend is still cautious when going back in the water

#### **LOOK BOTH WAYS**

(10/17) Waves arrive from all angles as north and south swells greet West Coast

#### **SURFING AMERICA PRIME: CHURCH**

(10/12) Griffin Colapinto takes two, Kulia Doherty wins again at second event on tour

#### **FALL IN**

(10/10) Broken-up south swell and crispy autumn conditions bless Golden State

More Surf News

#### **RELATED SURFLINE VIDEO**

#### **SAN DIEGO JEWELS**

(11/22) An artsy edit of Taylor Clark, Brett Jones, Nathaniel Curren, and more

#### STOKED AND BROKE

(08/30) A staycation surfari epic on zero dollars

### KORDUROY.TV: ONE DAY AT BLACKS

(01/11) San Diego locals score a fun day at Blacks in La Jolla

#### BLACKS

(12/17) Thanksgiving swell delivers at Blacks in San Diego

More Videos

Whether you're heading here for the first time on a trip or are a longtime local, below you'll find some other useful Surfline content on this surf zone. We're always stoked when users upload regional photos and videos -- and you're also encouraged to submit a Tripwire from the road or when you make it back home.

# Surfline Etiquette: The Bill Of Lefts And Rights

## 10 Rules to Travel and Surf By

- 1. Pick the right surfing spots for your ability and attitude. We need to be honest with ourselves about our ability, and our intentions.
- 2. Don't drop in on or snake your fellow surfer. In other words, do not catch a wave once another surfer has caught it by being in a deeper or more effective position at takeoff than you.
- 3. When paddling out to or within a break, it's your responsibility to stay out of the way of riders on waves. Once a rider has selected and caught a wave, all other surfers should do their best not to interfere with his or her enjoyment of the wave.
- 4. Learn to take turns. We all want it for ourselves. But we're not alone, which means sharing the wave-catching opportunities. Give someone a wave and help to create a positive vibe in the lineup.
- 5. In any surf session, respect the pre-existing vibe in the lineup. This holds true no matter your status, equipment or ability level. Take your time and let a few waves go by to ease into the rotation and the mindset of the other surfers.
- 6. Always aid another surfer in trouble. But don't put yourself in a situation over your head. Two surfers in need of help are in much worse a state than one.
- 7. When traveling, always respect the local surfers and their rights and customs, without forfeiting your own right to a wave. Take your time. Avoid traveling in large numbers and try to time your sessions when the crowd may lighten up. Let the locals set the pace.
- 8. Do not use your surfing advantages to abuse fellow surfers. This includes advantages such as surfboard length, surfing fitness and skill, local knowledge and authority, and (lamest of all) physical aggression and strength.
- 9. At all times be responsible for your equipment and respectful of others'. A surfboard can be very dangerous to its owner and other surfers, so take care anytime you bail your board.
- 10. Relax and enjoy your surfing and that of your fellow surfer. The presence of others in the water is an ongoing fact of life in lineups worldwide. Accepting this is the key to a healthy, flexible attitude in the water. More than anything else, crowd tensions in the surf can be eased by our individual ability to flow through situations and react positively when it's needed. Above all else, smile...

For the complete Bill of Rights and Lefts, go to surfline.com/surfology